

Wednesday, March 6, 2019

- 9:00 A.M. Meeting With Rick Gustin, Reliable 1
 RE: Plans and Specifications for County Office Building HVAC Replacement Project
 Courthouse Large Conference Room
- 10:00 A.M. Call To Order Courthouse Large Conference Room
- 3. Pledge Of Allegiance
- 4. Approval Of Agenda
- 5. HVAC Project Update
- 6. Approval Of Minutes

Documents:

02-27-2019 MINUTES.PDF

7. Approval Of Claims For Payment

Documents:

VENDOR PUBLICATION REPORT 3-6-2019.PDF

8. Utility Permits & Secondary Roads Department

Documents:

PERMIT MOTIONS 3-6-2019.PDF IOWA DOT PERMIT HWY 57 - ALDEN TO ACKLEY.PDF IOWA DOT PERMIT HWY 65 - ALDEN TO ACKLEY.PDF

9. Approve Contract For Bridge Replacement Projects FM-C042(94)—55-99 located in Section 15, Hardin Township FM-C042(95)—55-99 located in Section 22, Ellis Township

Documents:

42-CO42-094 FINAL PLANS.PDF 42-CO42-095 FINAL PLANS.PDF 42-C042-094 CONTRACT.PDF 2171 AND 6260.PDF

10. Change Of Status: Engineer's Office

Documents:

11. Auditor's Monthly Report

Documents:

AUDITORS REPORT OF FEES FEBRUARY 2019.PDF

12. Sheriff's Monthly Report

Documents:

SHERIFF MONTHLY REPORT FEBRUARY 2019.PDF

13. Resolution Declaring Emergency Medical Services (EMS) An Essential Service In Hardin County

Resolution Declaring Emergency Medical Services (EMS) an Essential Service in Hardin County, Iowa and Appointing a Hardin County EMS System Advisory Council

Documents:

EMERGENCY MEDICAL SERVICES RESOLUTION.PDF

14. Public Comments

Documents:

HARDIN COUNTY POLICY FOR PUBLIC COMMENT.PDF

- 15. Other Business
- 16. Adjournment
- 17. 11:30 A.M. Drainage
 VIEW REGULAR DRAINAGE MEETING AGENDA
 Courthouse Large Conference Room

HARDIN COUNTY BOARD OF SUPERVISORS MINUTES – FEBRUARY 27, 2019 WEDNESDAY - 10:00 A.M. COURTHOUSE LARGE CONFERENCE ROOM

Chair Reneé McClellan called the meeting to order. Also present were Supervisors Lance Granzow and BJ Hoffman; and Justin Ites, Dave McDaniel, Micah Cutler, Nick Schutt, Jessica Sheridan, Darrell Meyer, Doug Morse, Megan Mollenbeck, Rick Patrie, Taylor Roll, Tina Schlemme, Julie Towne, Dave Mitchell, Dustin Thompson, Angela De La Riva, Mark Buschkamp, Aaron Budweg, Julie Duhn, Jessica Lara, Bob Juber, Donna Juber, Lori Kadner, Curt Groen, and Nancy Lauver.

The Pledge of Allegiance was recited.

Hoffman moved, Granzow seconded to approve the agenda as posted. Motion carried.

Granzow moved, Hoffman seconded to approve the minutes of February 20, 2019. Motion carried.

Dustin Thompson, Reliable 1, provided an update on the progress of the HVAC replacement project. No action was necessary; informational only.

Hoffman moved, Granzow seconded to approve the February 27, 2019 claims for payment. Motion carried.

Utility Permits: None.

Secondary Roads Department:

Taylor Roll, County Engineer, provided a departmental update to the Board. No action was necessary; informational only.

Hoffman moved, Granzow seconded to approve the Jurisdiction Agreement for Designed Iowa Byways Byway Management, Off-Premise Sign Management and Signage Installation and Maintenance, as provided by the Iowa DOT to Engineer Roll. Motion carried.

Granzow moved, Hoffman seconded to table the Contract for Bridge Replacement Projects, FM-CO42(94)-55-99 located in Section 15, Hardin Township and FM-CO42(95)-55-99 located in Section 22, Ellis Township. Motion carried.

Hoffman moved, Granzow seconded that the following Resolution No. 2019-07, Resolution to Quit Claim a County Road, be adopted. Roll Call Vote: "Ayes" Hoffman, Granzow and McClellan. "Nays" None. Resolution No. 2019-07 is hereby adopted as follows:

RESOLUTION TO QUIT CLAIM A COUNTY ROAD Hardin County Resolution No. 2019-07

<u>WHEREAS</u>, A public hearing was conducted on January 17th, 1978 as required by law to vacate of multiple portions of Hardin County Secondary Road, lying in the Plat of the Town of Sherman, Iowa;

<u>WHEREAS</u>, A public hearing was conducted on December 19th, 2018 to discuss the deeding of multiple portions of Hardin County Secondary Road, lying in the Plat of the Town of Sherman, Iowa;

WHEREAS, No objections have been received, either in writing or by persons present.

NOW, THEREFORE BE IT RESOLVED by the Hardin County Board of Supervisors that the subject sections be ordered closed and denies any and all claims for damages.

Hardin County Quit Claims it's interest to the following property owners:

Travis H. Thomas and Wendy S. Thomas

Parcel A: A twenty (20) foot alley in Block 3, lying between Depot Avenue and Finn Avenue in the Plat of the town of Sherman, Iowa, containing 0.07 acres. Parcel B: The North twenty (20) foot of Oak Street and West twelve (12) foot of Oak Street, lying between Depot Avenue and Finn Avenue in the Plat of the town of Sherman, Iowa, containing 0.08 acres.

Parcel D: A twenty (20) foot alley in Block 2, lying between Depot Avenue and Finn Avenue in the Plat of the town of Sherman, Iowa, containing 0.07 acres. Parcel F: The East twenty (20) foot of Depot Avenue except the North seventeen (17) feet, lying between Larch Street (County Highway D47) and Main Street in the Plat of the town of Sherman, Iowa, containing 0.32 acres, subject to an easement, which shall run with Parcel E, and described as the West five (5) foot of the East twenty (20) foot of Depot Avenue, lying between Oak Street and Main Street in the Plat of the town of Sherman, Iowa. Said easement is for ingress and egress and shall further permit the removal and trimming of trees and brush that interferes with ingress and egress, but shall not permit any other improvements on the land by any party that interferes with said ingress and egress.

Earl E. Craighton

Parcel C: The South forty (40) foot of Oak Street, except the West twelve (12) foot of Oak Street, lying between Depot Avenue and Finn Avenue in the Plat of the town of Sherman, Iowa, containing 0.13 acres.

L & S Seed Co

Parcel E: The West thirty (30) foot of Depot Avenue except the North seventeen (17) feet, lying between Larch Street (County Highway D47) and Main Street in the Plat of the town of Sherman, Iowa, containing 0.48 acres.

Parcel F: An easement, which shall run with Parcel E, and described as the West five (5) foot of the East twenty (20) foot of Depot Avenue, lying between Oak Street and Main Street in the Plat of the town of Sherman, Iowa. Said easement is for ingress and egress and shall further permit the removal and trimming of trees and brush that interferes with ingress and egress, but shall not permit any other improvements on the land by any party that interferes with said ingress and egress.

Passed and adopted this <u>27th</u> day of <u>February</u>, <u>2019</u>.

/s/ Reneé McClellan Reneé McClellan, Chairperson Board of Supervisors

Attest:

/s/ Jessica Lara Jessica Lara Hardin County Auditor

February 27, 2019

Hoffman moved, Granzow seconded to approve the change of status for James Mount, IRVM Intern, to an as-needed status after 3/1/2019. Motion carried.

Hoffman moved, Granzow seconded to approve the application for liquor license for Eagle City Winery for Class C Native Wine and Sunday Sales. Motion carried.

Public Comments:

Comments were received from Nick Schutt regarding County road maintenance, Julie Duhn regarding public notices, and Bob Juber on recycling.

Doug Morse and Megan Mollenbeck, Hansen Family Hospital, addressed specialty clinics and ambulance services.

Julie Towne, Greenbelt Home Care, and Dave Mitchell, City of Eldora, reported the City of Eldora voted to get out of the agreement with Greenbelt Home Care as a 25% owner.

Other Business:

Supervisor Lance Granzow offered special thanks to the Secondary Road crew, the Sheriff's Office and Emergency Management for all of their efforts during last Sunday's blizzard.

Hoffman moved, Granzow seconded to adjourn. Motion carried.

Reneé McClellan, Chair	Jessica Lara
Board of Supervisors	Hardin County Auditor

Ackley Public Library	\$715.65
Ackley Publishing Co. Inc	\$725.00
Airgas North Central Alden Public Library	\$239.47 \$1,326.57
Alliant Energy	\$1,326.57 \$699.79
Arnold Motor Supply	\$86.00
Baylen Haglund	\$10.91
Boeke Funeral Home	\$1,300.00
Carstens of Iowa Falls	\$2,472.00
CBM Food Service	\$3,905.24
Central Iowa Detention Ctr	\$250.00
Central Lock & Key, Inc	\$305.00
CenturyLink	\$10,008.23
CenturyLink	\$16.35 \$413.61
CenturyLink Cintas Corporation	\$413.61 \$75.15
City of Ackley	\$97.20
City of Eldora	\$1,832.85
City of Hubbard	\$46.78
City of Iowa Falls	\$2,115.12
City of New Providence	\$29.33
Connie J Mesch	\$50.00
Craig Froning	\$15.00
Craig W Boomgarden	\$80.00
Culligan Danita Wheatley	\$20.70 \$40.00
Davis F Horton	\$ 4 0.00 \$69.51
Elaine Frerichs	\$15.00
Eldora Hardware	\$35.91
ElectionSource	\$7,381.50
Fast Lane Motor Parts LLC	\$142.83
Franklin County Sheriff	\$38.48
Galls Incorporated	\$615.75
GATR of Des Moines, Inc	\$192.50
GovConnection, Inc	\$910.47
Greenbelt Home Care Grundy Co. Memorial Hospital	\$7,166.66 \$82.00
Hardin Co Agriculture Soc	\$2,000.00
Hardin Co Extension	\$45.00
Hardin Co Solid Waste & Recycl	\$35,363.00
Hardin County Sheriff	\$9,031.00
Hubbard Public Library	\$1,277.28
la Dept of Public Health	\$71.23
la Dept of Transportation	\$600.00
ICIT Treasurer	\$250.00
lowa Falls Diesel Service LLC	\$144.73 \$750.00
lowa Falls Glass Inc	\$750.00 \$40.00
Iowa Floodplain & Stormwater Management Assoc Iowa Regional Utilities Assoc.	\$ 4 0.00 \$128.01
ISAC	\$190.00
ISCTA District 1 Treasurer	\$30.00
Kirk Ridout	\$625.00
Lawson Products Inc	\$1,313.07
Leland P Mosch	\$21.00
Machel R Eichmeier	\$33.75
Mail Services LLC	\$551.65
Maria Kay Williams	\$221.20
McDowell & Sons Contractors Michael Roll	\$330.00 \$15.00
Mid-America Publishing Corp	\$564.60
Mid-lowa Community Action Inc.	\$187.50
Mindy Fritz	\$40.00
National Sheriffs' Association	\$115.00
Pegasus Sustainability Solution	\$141.00
Piper Jaffray & Co.	\$1,000.00
Pitney Bowes Global Financial	\$1,679.10
Radcliffe Public Library	\$1,496.18
RC Systems- Waterloo Office Reliable1	\$600.00 \$288,953.62
Robert Dotson	\$288,953.62 \$40.00
Rock C Store	\$40.00 \$190.70
Sadler Power Train Inc	\$442.41
-	•

Scott's Sales	\$990.00	
Snap-On-Tools	\$210.00	
Speck Electric	\$7,000.00	
Steamboat Rock Library	\$948.80	
Storey Kenworthy	\$342.36	
Thomson Reuters - West	\$50.99	
Times Citizen	\$1,040.55	
Tyler Technologies Inc	\$280.00	
Union Public Library	\$1,404.85	
UnityPoint Health	\$825.00	
Verizon Wireless	\$1,655.59	
VISA	\$2,772.68	
Walmart Community	\$63.55	
William J Hoffman	\$221.40	
Windstream Communications	\$916.74	
Wright County Sheriff	\$40.80	
Ziegler Incorporated	\$238.13	

Grand Total \$411,009.03

Renee McClellan, Chair Board of Supervisors

Jessica Lara Hardin County Auditor

Iowa DOT permit application

Motion to approve Iowa DOT permit application by Aureon Network Services for the purpose of boring cable along the north side of Highway 65 from Mallard Avenue to the City of Ackley.

<u>lowa DOT permit application</u>

Motion to approve Iowa DOT permit application by Aureon Network Services for the purpose of boring cable along the north side of Highway 57 from Mallard Avenue to the City of Ackley.



APPLICATION AND AGREEMENT FOR USE OF HIGHWAY RIGHT-OF-WAY FOR UTILITIES ACCOMMODATION

FOR DEPARTMENT USE ONLY	ļ.,,						
Permit Number	Highwa		Co	ounty			
OOT Project Number				Ex	(piration	/Completi	on Dat
PPLICANT (INDIVIDUAL OR COMPANY	<u> </u>						
First Name leff		Last Name Klocko			none Nu 02-515-8	mber 30-0445	Ext.
Company Name Aureon Network Services				Ph	none Nu	mber	Ext
Street Address 7760 Office Plaza Drive South			City/Town West Des Moines	•	State IA	ZIP Cod 50266	е
e-Mail Address jeff.klocko@aureon.com		Secon	ndary e-Mail Address		•		
NSTALLATION TO BE ACCOMMODATE Approval is hereby requested to enter with and further described as follows. The installation shall consist of: Directional bore of (1)-1.25" HDPE conductional bore count is to be 96ct single proposed plans for actual route. Traffic conductions are the statement of the statement o	in the state highway right- duit containing (1)-armored mode armored fiber. Pro	d fiber cable. Opposed plans w	Construction shall commence	e as soon a	s all perr	nits have b	een
Approval is hereby requested to enter with and further described as follows. The installation shall consist of: Directional bore of (1)-1.25" HDPE conductional bore of the following shall be	in the state highway right- duit containing (1)-armored mode armored fiber. Pro	d fiber cable. Opposed plans w	Construction shall commence	e as soon a	s all perr	nits have b	een
pproval is hereby requested to enter with and further described as follows. The installation shall consist of: Directional bore of (1)-1.25" HDPE condequired. Fiber count is to be 96ct single roposed plans for actual route. Traffic condenses the state of the state	uit containing (1)-armored mode armored fiber. Proportrol TC-202 to be used.	d fiber cable. Opposed plans w	Construction shall commence ill occupy Hwy. 65/57 from	e as soon a Mallard A	s all perr	nits have b 4th Street.	een See
pproval is hereby requested to enter with and further described as follows. The installation shall consist of: Directional bore of (1)-1.25" HDPE condicquired. Fiber count is to be 96ct single roposed plans for actual route. Traffic count is to be a shall be located as shown on the ccommodation Policy for submittal or	uit containing (1)-armored mode armored fiber. Proportrol TC-202 to be used.	d fiber cable. Opposed plans w	Construction shall commence ill occupy Hwy. 65/57 from current lowa Departmention 115.8 (3).) http://www.	e as soon a Mallard A	s all perr	nits have b 4th Street.	een See
opproval is hereby requested to enter with nd further described as follows. The installation shall consist of: Directional bore of (1)-1.25" HDPE conductional count is to be 96ct single	uit containing (1)-armored mode armored fiber. Proportrol TC-202 to be used.	d fiber cable. Opposed plans whereto. (See ents. See Sec	Construction shall commence ill occupy Hwy. 65/57 from	e as soon a Mallard A	s all perr ve. to 14	nits have b 4th Street. on Utility	een See
pproval is hereby requested to enter with a further described as follows. The installation shall consist of: Directional bore of (1)-1.25" HDPE condicquired. Fiber count is to be 96ct single roposed plans for actual route. Traffic conditions are actual route.	detailed plan attached if detailed plan requirem ye is located in Section on Highway right- on the state highway righway right- on the state highway right- on the state highway righway right- on the state highway righway righway righway righw	d fiber cable. Opposed plans whereto. (See ents. See Sec	Construction shall commence ill occupy Hwy. 65/57 from current lowa Departmention 115.8 (3).) http://www.	e as soon a Mallard A	s all perr	nits have b 4th Street. on Utility	een See
pproval is hereby requested to enter with and further described as follows. The installation shall consist of: Directional bore of (1)-1.25" HDPE conduction of the count is to be 96ct single proposed plans for actual route. Traffic conduction of the commodation Policy for submittal of	detailed plan attached if detailed plan requirem ye is located in Section on Highway right- on the state highway righway right- on the state highway right- on the state highway righway right- on the state highway righway righway righway righw	d fiber cable. Opposed plans whereto. (See ents. See Sec	Construction shall commence ill occupy Hwy. 65/57 from current lowa Departmention 115.8 (3). http://www.	e as soon a Mallard A	s all perrve. to 14 sportation/traffic/ (miles)	on Utility	een See
pproval is hereby requested to enter with and further described as follows. The installation shall consist of: Directional bore of (1)-1.25" HDPE condicquired. Fiber count is to be 96ct single proposed plans for actual route. Traffic conditions are proposed work as described above angle and a second plans for actual route.	detailed plan attached if detailed plan requirem ye is located in Section on Highway No. limits	hereto. (See ents. See Sec	Construction shall commence ill occupy Hwy. 65/57 from current lowa Departmention 115.8 (3).) http://www.	e as soon a Mallard A	s all perrove. to 14 sportation/traffic/ (miles)	on Utility	een See

be provided to the public upon request.

The utility company, corporation, applicant, permit holder or licensee, (hereinafter referred to as the Permit applicant) agrees with the lowa Department of Transportation (hereafter referred to as the Department) that the following stipulations and those special requirements as listed on this document shall govern under this permit after it is approved by the Department.

A. General

- 1. The installation shall meet the requirements of local municipal, county, state, and federal franchise rules and regulations, regulations and directives of the Iowa State Commerce Commission; the Iowa Department of Natural Resources, all rules and regulations of the Department and any other laws or regulations applicable.
- 2. The Permit Holder shall be fully responsible for any future adjustments of the facilities within the established highway right-of-way caused by highway construction or maintenance operations.
- 3. As per Section 115.8(8) of the Utility Accommodation Policy, As-Built plans are due within 90 days after completion of construction, the utility owner shall submit to the district representative an as-built plan.
- 4. The work described in this permit shall be completed as proposed in compliance with the stipulations and special requirements within one year from the date Department approval is received for said request. Failure on the part of the Permit Holder to abide by the stipulations or in constructing the work described as stipulated and within the time frame stated shall render this agreement and request null and void. The Permit Holder also agrees to save the State of Iowa and the Department harmless of any damages or losses that may be sustained by any person, or persons, on account of the conditions and requirements of this agreement.
- 5. Non-compliance with any of the terms of the Department's policy, permit, or agreement, may be considered cause for shut-down of construction operations, revocation of the permit, or withholding of relocation reimbursement and/or withholding of future application approvals until compliance is confirmed. The cost of any work deemed necessary to be performed by the State in removal of noncomplying construction will be assessed against the Permit Holder.

B. Construction and Maintenance

- 1. The location, construction and maintenance of the utility installation covered by this application shall be in accordance with the current Department's Utility Accommodation Policy. http://www.iowadot.gov/traffic/pdfs/UtilityPolicy.pdf
- 2. Before beginning any work in the highway right-of-way, it is the responsibility of the Permit Holder to obtain an easement from the drainage district if necessary. The Department assumes no responsibility for advising the Permit Holder of each location of a drainage district crossing. It is the Permit Holder's responsibility to locate these crossings and obtain any necessary easements or permission from the drainage district. See Code of Iowa, Chapter 468 for additional information.
- 3. A copy of the approved permit shall be available on the job site at all times for examination by Department personnel.
- 4. Operations in the construction and maintenance of this utility installation shall be carried on in such a manner as to cause minimum interference to or distraction of traffic on said highway.
- 5. Traffic protection shall minimally be in accordance with Part VI of the current Manual on Uniform Traffic Control Devices for Streets and Highways. The applicant shall be responsible for correctly using traffic control devices including signs, warning lights, and channelizing devices as needed while work is in progress or the clear zone is impacted. Flagging operations are the responsibility of the applicant. The Department's TC XXX Series Standards are the preferred traffic control specification plans.

http://www.iowadot.gov/design/stdplne_tc.htm

- 6. The applicant shall seed and mulch all disturbed areas within the highway right-of-way and shall be responsible for the vegetative cover until it becomes well established. Any surfaced areas such as driveways or shoulders and sodded waterways and plantings which are disturbed shall be restored to their original condition. Any damage to any other underground facilities during installation shall be repaired at the permit holder's expense.
- 7. All personnel in the highway right-of-way shall wear ANSI 107 Class 2 apparel at all times when exposed to traffic or construction equipment.
- 8. As per Policy Section 115.4(9) parking or storage in the clear zone is prohibited. When not in actual use, vehicles, equipment and materials shall not be parked or stored within the clear zone or median.
- 9. Unless specifically noted in Special Requirements section, all work performed within the right-of-way shall be restricted to 30 minutes after sunrise to 30 minutes before sunset.
- 10. Pedestals shall be placed within 12 inches of the right-of-way line.
- 11. All above and below ground appurtenances (pedestals, hydrants, drains, accesses, etc.) shall be marked with high visibility posts and signs. The minimum height requirement for the signs shall be 5 foot. Urban Roadway Sections may be exempted with department approval.

C. Liability

- 1. To the extent allowable by law, the Permit Holder agrees to indemnify, defend, and hold the Department harmless from any action or liability arising out of the design, construction, maintenance, placement of traffic control devices, inspection, or use of the Permit Holder's facilities. This agreement to indemnify, defend, and hold harmless applies to all aspects of the Department's application review and approval process, plan and construction reviews, and funding participation.
- 2. The Permit Holder shall indemnify and save harmless the State of Iowa, its agencies and employees, from any and all causes of action, suits at law or in equity, for losses, damages, claims or demands, and from any and all liability and expense of whatsoever nature, arising out of or in connection with the Permit Holder's use or occupancy of the public highway.
- 3. The State of Iowa and the Department assume no responsibility for damages to the Permit Holder's property occasioned by any construction or maintenance operations on said highway if the facilities are not located in accordance with this permit.
- 4. The State of Iowa, its agencies or employees, will be liable for expense incurred by the Permit Holder in its use and occupancy of the highway right-of-way only when negligence of the State, its agencies or employees, is the sole proximate cause of such expense. Whether in contract, tort or otherwise, the liability of the State, its agencies and employees, is limited to the reasonable, direct expense to repair damaged utilities, and in no event will such liability extend to loss of profits or business, indirect, special, consequential or incidental damages.

D. Notification

- 1. The Permit Holder is responsible for contacting **lowa One-Call (1-800-292-8989)** and request the location of all underground utilities forty-eight (48) hours before excavation. Before beginning work in the highway right-of-way, the Permit Holder shall also contact any other known utility located in the area of the proposed work.
- 2. The Permit Holder agrees to give the Department forty-eight (48) hour notice of its intention to start construction or to perform routine maintenance on the highway right-of-way. Said notice shall be made to the local DOT contact person whose name is shown on Page 3.
- 3. **511 Notification**-In accordance with lowa Code section 321.348, cities and utilities **may not obstruct or close** primary highways or primary highway extensions (State highways within city limits) **without prior consent of the lowa DOT**, except in emergency situations. Before setting up a lane closure or a vertical/horizontal restriction of any kind on a primary highway, call your local lowa DOT Maintenance garage and call the Traffic Management Center per attached documents. Except in emergency situations, a 10 day advance notice is required.

http://www.iowadot.gov/traffic/utility/pdfs/511UtilityNotification.pdf

E. Buy America

Buy America applies to relocations of utility facilities that must move due to highway projects under certain specific conditions that include reimbursable locations and relocations due to interstate projects.

Please contact the Department's District Engineering Operation Technician (EOT) for more information on Buy America requirements or visit the following link: http://www.iowadot.gov/traffic/utility/utility.html

Permit Number:	

FOR DEPARTMENT USE ONLY

Special Requirements - in addition to the stipulations above, the following special requirements shall apply to this permit:

Applicant Signature and Agreement

The undersigned have read the stipulations of this permit agreement as stated, as well as attachments which may be included, and by signing this application agree to abide by all stipulations and to complete the work as proposed in compliance with the stipulations and attachments within one year from the date Department approval is granted for said request. Failure on the part of the applicant to abide by the stipulations or to construct the work desired as stipulated and within the time frame stated shall render this agreement and request null and void. The undersigned also agrees to save harmless the State of Iowa and the Iowa Department of Transportation from any damage or Iosses that may be sustained by any person or persons on account of the conditions and requirements of this agreement.

	Name of Agent (Print or Type)	Agent/Owner (Signature	XX	Title Outside	Plant En	gineer
Ì	Name of Owner (Print or Type) Jeff Klocko			Date 3/5	5/2019	
	e-Mail Address jeff.klocko@aureon.com			,		
Ì	CITY ACTION (IF PROPOSED WORK IS WITHIN	N AN INCORPORATED (CITY, CITY ACT	ION IS REQUIRE	D)	
	"The undersigned city joins in the grants embed condition that all of the covenants and undertaking of the undersigned city and recommends action of	ngs therein running to the	Iowa Departme	nt of Transportation	n shall ir	nure to the benefit
	Recommend Approval Do N	Not Recommend Approval		х	None Re	equired
	Handwritten Signature	Title		Date		
	Type or Print Name		Authorized Office	cial for the City of		
	e-Mail Address					
i	COUNTY ACTION (IF PROPOSED WORK CROS	SSES COUNTY RIGHT-0	OF-WAY, COUN	TY ACTION IS RE	EQUIRE	0)
	"The undersigned county joins in the grants em condition that all of the covenants and undertakin of the undersigned county and recommends action Recommend Approval Do N	ngs therein running to the	Iowa Departme	nt of Transportation	n shall ir	nure to the benefit official".
ĺ	Handwritten Signature	Title		Date		
ı	Trandwritterr Signature	THE		Date		
	Type or Print Name		Authorized Office	cial for the County	of	
	e-Mail Address					
	FEDERAL HIGHWAY ADMINISTRATION ACTION	ON (WHEN REQUIRED)				
	Recommend Approval Do N	Not Recommend Approval		\boxtimes	None Re	equired
	Authorized FHWA Representative Signature				Date	
	DEPARTMENT OF TRANSPORTATION FINAL	ACTION				
		lication Denied		Permit Number:		
	Authorized Highway District Representative	Signature			Date	
l	e-Mail Address			l		
	Notice of intention to commence activities on the hig actually commencing the activities as herein granted Transportation representative. Except in emergencies	d by this approved applicati	on. Notice is to be	e given to the follov	ving Iowa	
	Local DOT Contact Person (Type or Print Name)				Phone	e Number
	Street Address		City/Town		State IA	ZIP Code
٠	e-Mail Address					

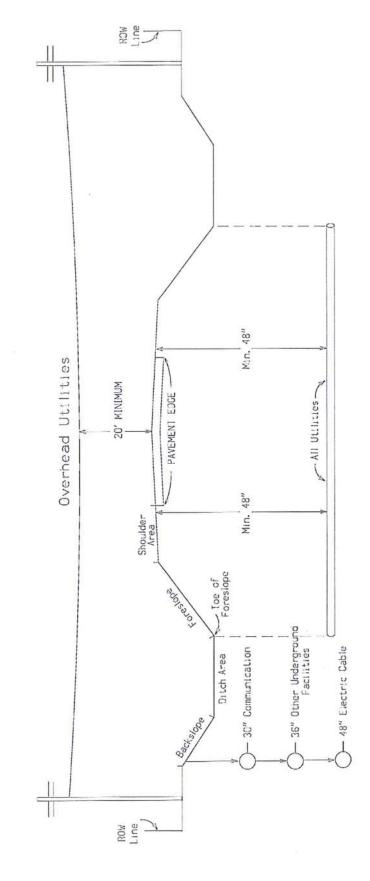


Site Plan & Attachments Checklist for IDOT Utilities Accommodation Permit

\checkmark	Plans showing IADOT Highway Centerline, Highway Number, DOT Stationing and Milepost are required.
\checkmark	Visible orientation (North Arrow) and identifying landmarks are required.
\checkmark	Clearly identify Right Of Way (ROW) line with horizontal distance from highway centerline shown, including all breakpoints and changes in the ROW distances.
\checkmark	Provide Iowa One Call design request information. (Minimally, the list of utilitities)
\checkmark	List all of the existing utilities in the installation area. Describe how your installation will address existing utilities that are in conflict, and show all observable existing features, such as power poles, pedestals, markers, handholes, trees, etc.
\checkmark	Show all Construction features/Bore Pits with the running line and horizontal distance from roadway edge or centerline. (showing Clear Zone compliance) http://www.iowadot.gov/traffic/pdfs/UtilityPolicy.pdf
\checkmark	Show the start/stop stationing and depths or elevations for all bores, longitudinal and transverse.
\checkmark	Show the start/stop stationing and depths or elevations for all plowing locations.
\checkmark	Show easing start/stop locations, lengths, diameter, and material if easings are used.
✓	Show all facilities that are to be installed on the site plan. This includes pedestals, wire, conduit, poles, guy anchors, junction boxes, handholes and manholes. ALL MUST BE REFERENCED BY DOT Stationing and distance from centerline.
\checkmark	Show where installation starts and stops, leaves ROW, stops at existing pedestal, pole, etc. Use IADOT stationing and distance from centerline of the start and stops.
\checkmark	Identify any physical focal points, posts, pedestals, shutoffs, overflow valves, hydrants, etc.
\checkmark	Describe any other work to accomplish installation before, during and/or after installation, including: removal of brush/trees, removal of underbuild, construction of access, fence removal, fence replacement, etc.
\checkmark	Identify unusual issues to be pointed out on the site plan. CLARITY IS THE KEY, we can't assume you will do it if it is not shown in the plan.
	<u>Attachments</u>
	Proper Traffic Control Standards (IADOT TCxxx Series Standard plans preferred) Available at - http://www.iowadot.gov/design/stdplne_tc.htm
	Required Height / Depth Typical (Supplied by the Department)
	Tile Repair Guide (Rural Locations) (Supplied by the Department)
	Special Seeding Requirements and Erosion Control (Supplied by the Department)
	511 Lane Restriction Requirements (If lane restriction is anticipated) (Supplied by the Department)
	If paper applications are submitted, at least 2 sets of site plans (11 x 17 preferred) and 1 original of the permit application with all original signatures (Scanned and emailed copies are accepted)

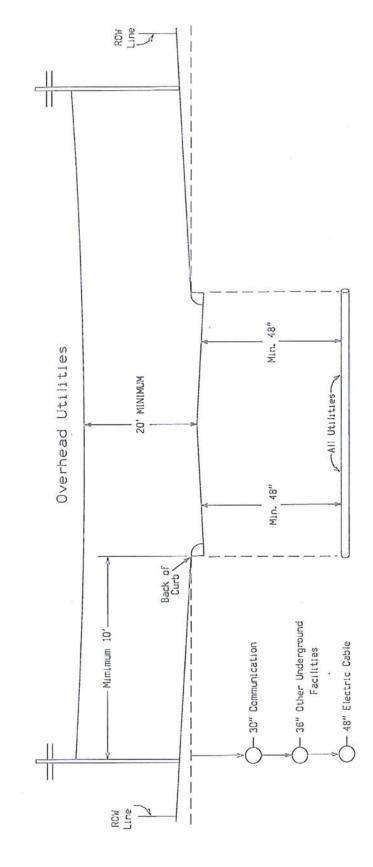
ALL ITEMS MUST BE LEGIBLE FOR REVIEW AND FOR RESCANNING PURPOSES

Minimum Policy Requirements Rural Section Non-Freeway Highway



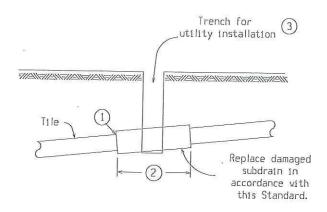
Utilities shall be locted between the toe of foreslope and the highway row line. Utilities should be located as near to the highway row line as practical. See Utility Policy, Section 115.13 for further details. Notes:

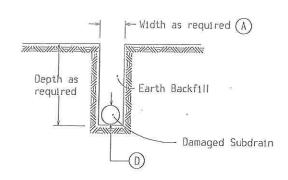
Minimum Policy Requirements Urban Section Non - Freeway Highway



Notes: Utilities shall be located between back of curb and the highway row. Utilities should be located as near to the highway row line as practical. See Utility Policy, Section 115.13 for further details.

Tile Line Repair Guideline





Note:

Replacement of drainage tile shall be accomplished so as to cause the minimum of disturbance to existing field tile. The repaired drainage tile shall be left in a functional condition with special emphasis placed on maintaining existing flow line elevations.

(A)= A minimum of 24" shall be excavated outside the normal utility trench wall or such greater width as may be required to expose a minimum of 12" of undamaged drain tile.

REPL	ACE	MENT	SCH	HEDU	LE -	CA	SE '	Α'		
Existing Tile ①	4	6	8	10	12	15	18	21	24	>24
Proposed Subdrain Size										
Concrete Pipe	SET	5.	12	15	15	18	21	24	30	D+6"
Coated C.M.P.	10	12	15	18	21	24	30	36	36	*

* Replacement sizes provide equivalent capacity based on 6'' settlement assumming a 0.20% slope with n = 0.013 for concrete pipe and n = 0.025 for corrugated pipe (Manning Formula)

NOTES:

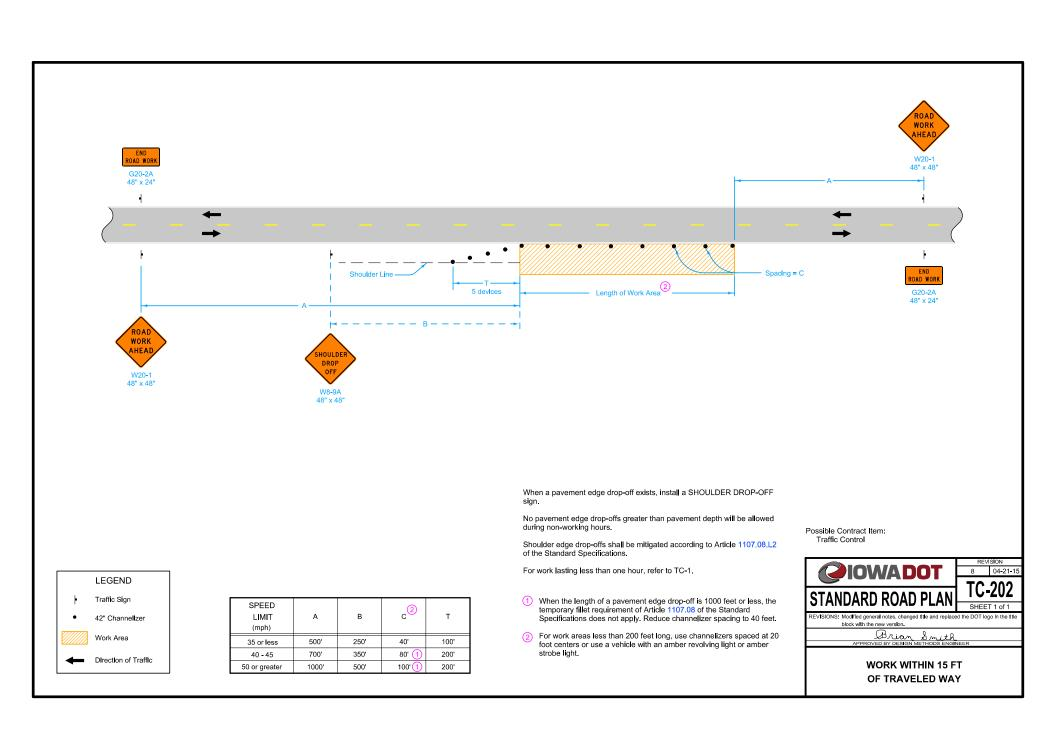
Tile lines disturbed within the right-of-way (outside the Roadway Embankment Area \star) limits shall be repaired as follows:

May be repaired with schedule 40 PVC pipe of compatible size or in accordance with the replacement schedule-case 'A' as listed above. Replacement with schedule 40 PVC pipe shall require using a connecting device of a Femco plain and plain flexible pipe coupling or equal.

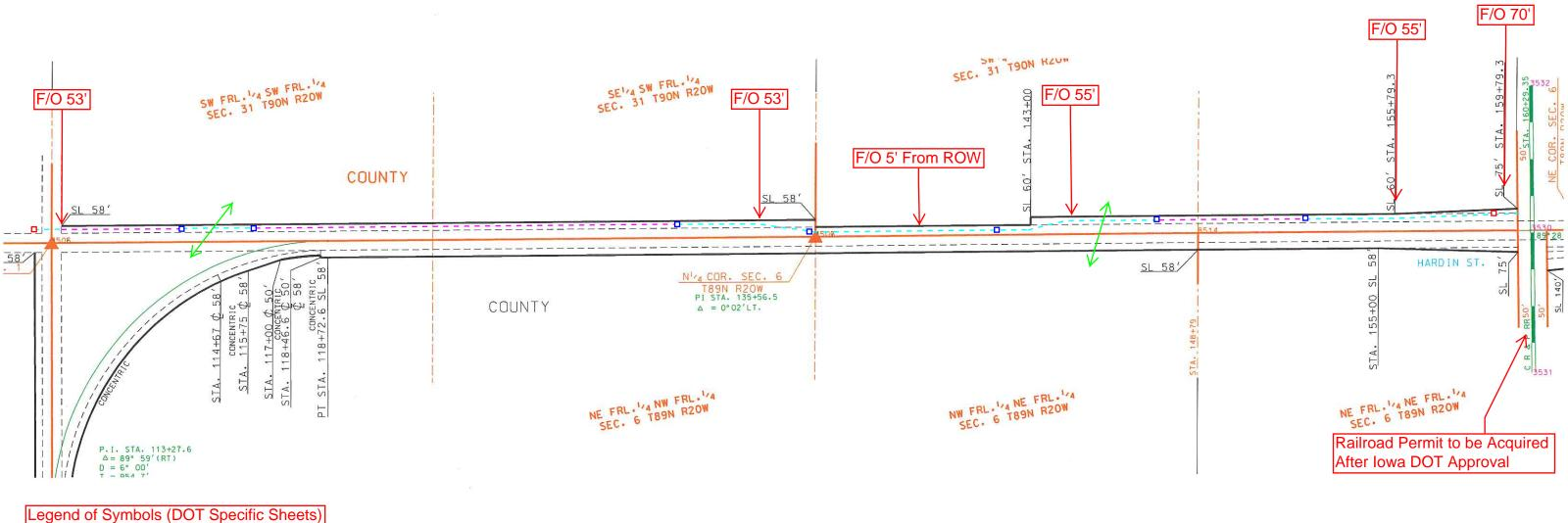
Tile lines disturbed within the "Roadway Embankment Area" shall be replaced in accordance with the replacement schedule - case 'A' stated above and as follows:

()Concrete collar to be placed around joint where existing tile line and corrugated aluminized metal pipe connect.

- Minimum length of corrugated metal pipe shall be 4 feet. Minimum length of 2 feet on each side of the tile line break location.
- ③Trench shall be backfilled with 8 inches loose material, compacted to 6 inches with a minimum of 95% compaction of natural density.
 - A. Backfill and compact area around drain tile to be completed by hand until new tile is completely covered. Remainder of the trench shall be backfilled by acceptable methods.
 - B. Area shall require inspection by the Iowa Department of Transportation inspectors or their designated personnel prior to backfilling of trench.
- * "Roadway Embankment Area" is defined as the area lying between the foreslopes of a two-lane roadway and from near foreslope to far foreslope of a four lane roadway.



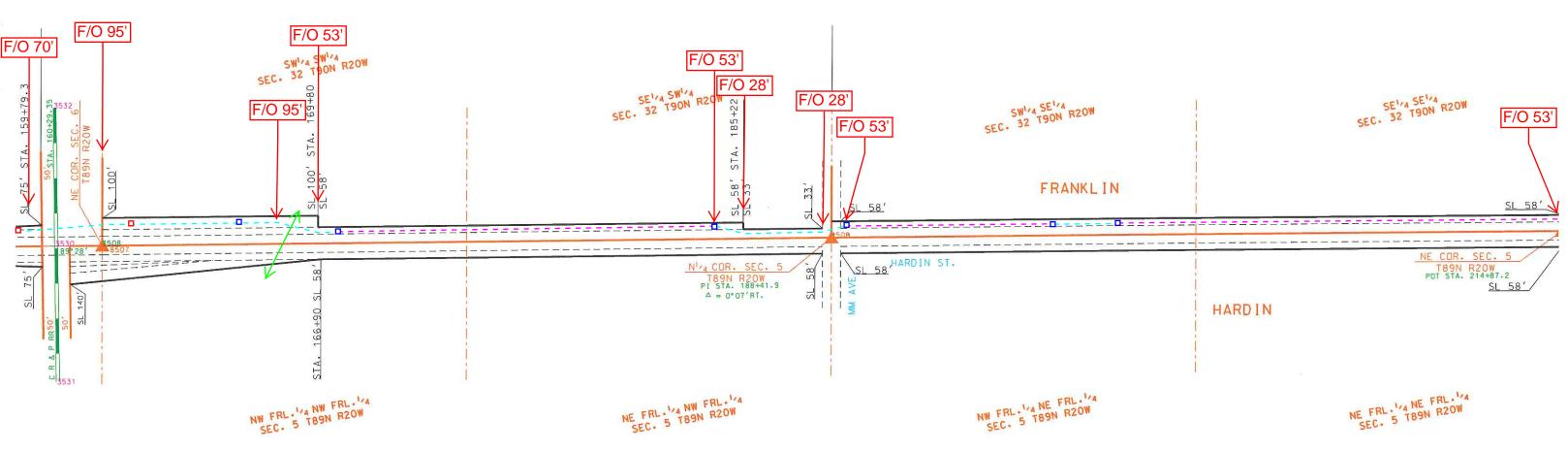




- Bore Pit
- Proposed Handhole
- Conduit Bore
- --- Conduit Plow
- ← Drainage District Tile

Drainage District(DD) Project Notes:

- 1. The DD tiles shown on these plans are only shown as an approx. location and should be field located with the help of the Hardin County DD representative.
- 2. Any potholed tile left unattended is to be covered up until it is backfilled.
- 3. Refer to Hardin County DD office for any related questions.

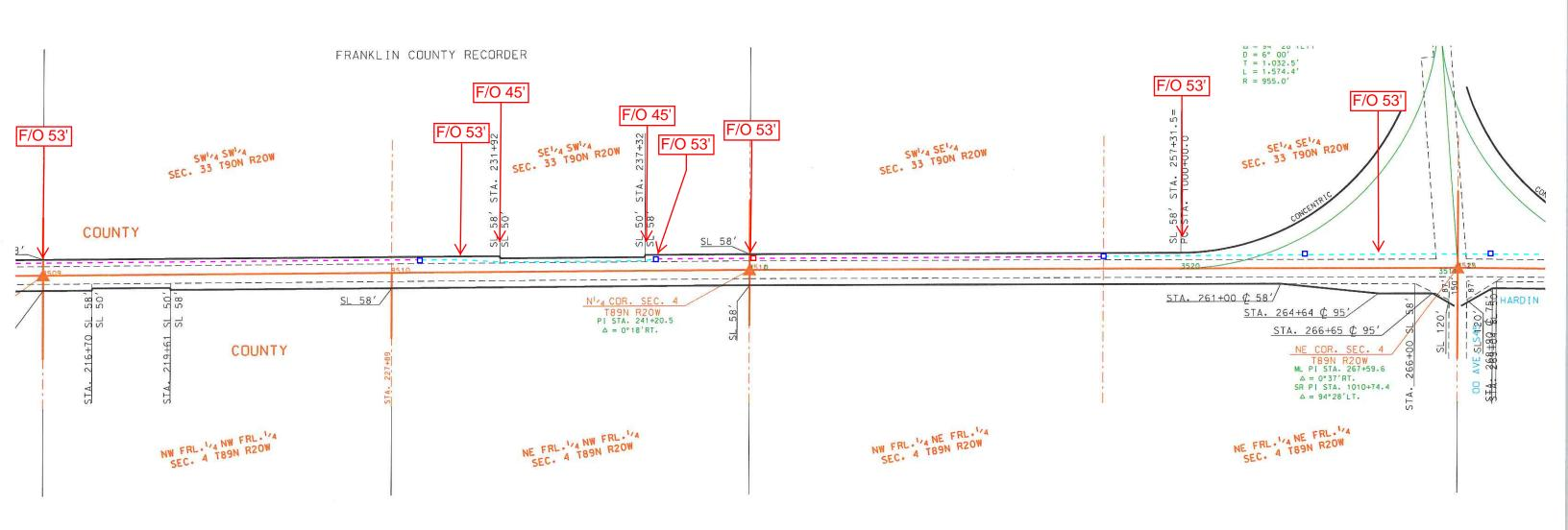


- Bore Pit
- Proposed Handhole
- ----Conduit Bore
- ----Conduit Plow
- Drainage District Tile

Drainage District(DD) Project Notes:

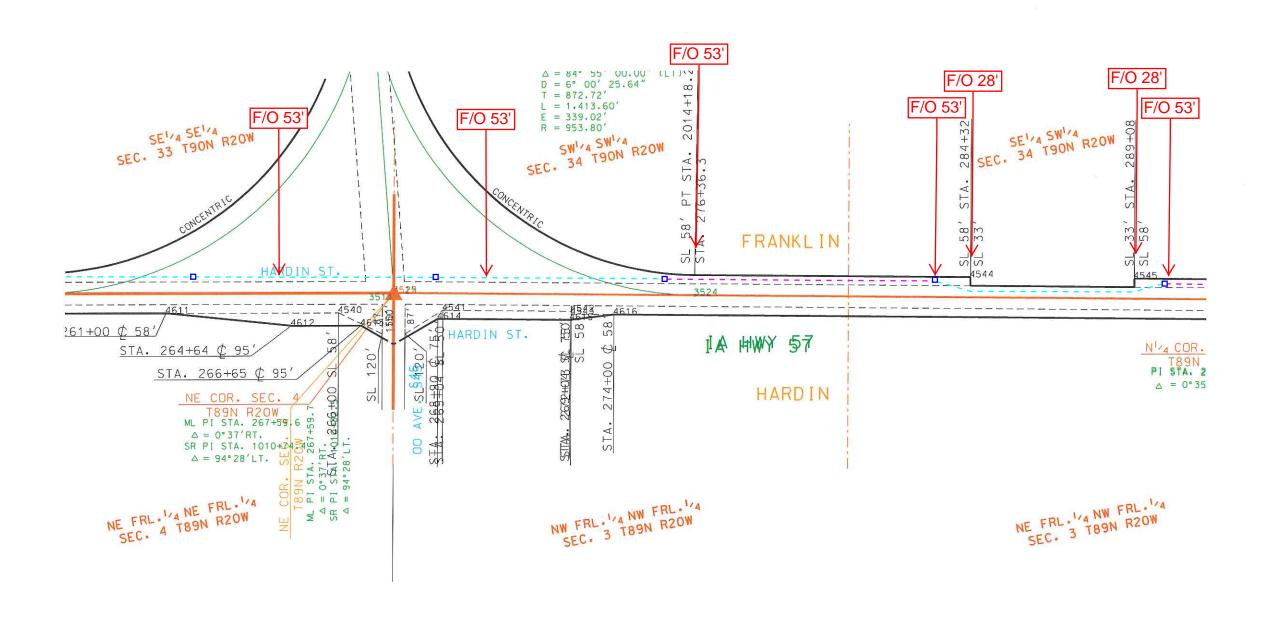
- 1. DD tiles are shown as a green arrow.
- 2. The drainage tiles shown on these plans are only shown as an approx. location and should be field located with the help of the Hardin County DD representative.
- 3. Any pothole left unattended is to be covered up until it is backfilled.
- 4. Refer to Hardin County DD office for any related questions.





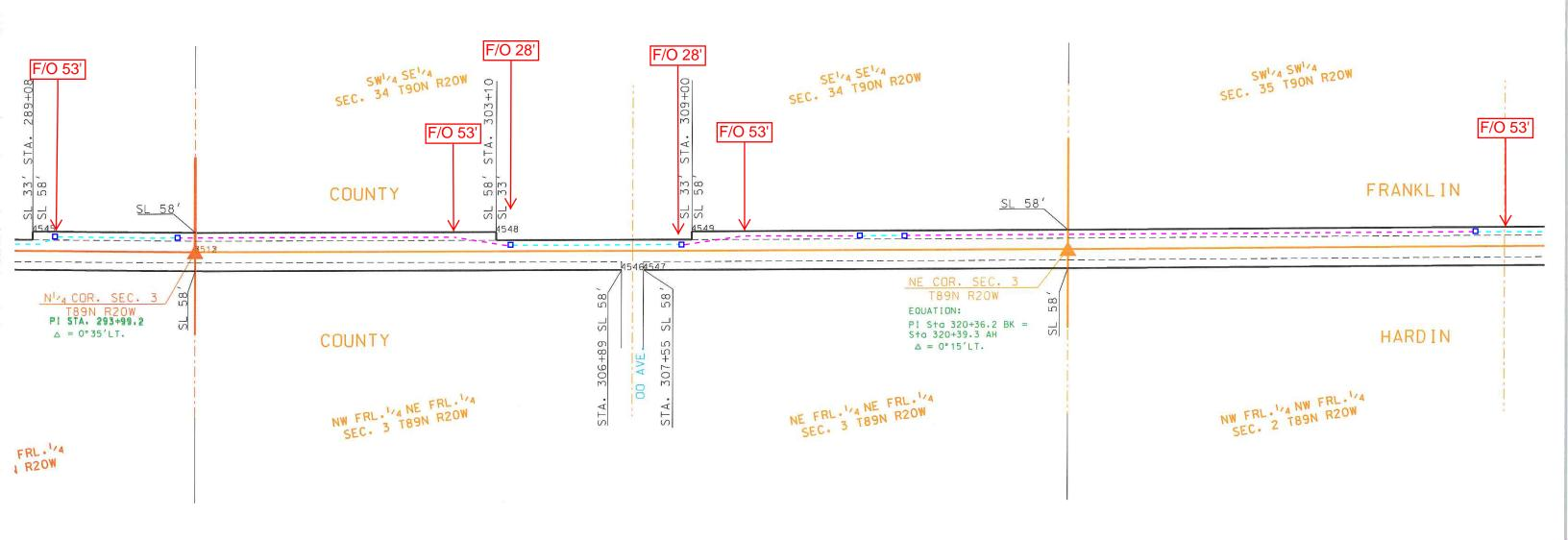
- Bore Pit
- Proposed Handhole
- ----Conduit Bore
- ----Conduit Plow
- ← Drainage District Tile



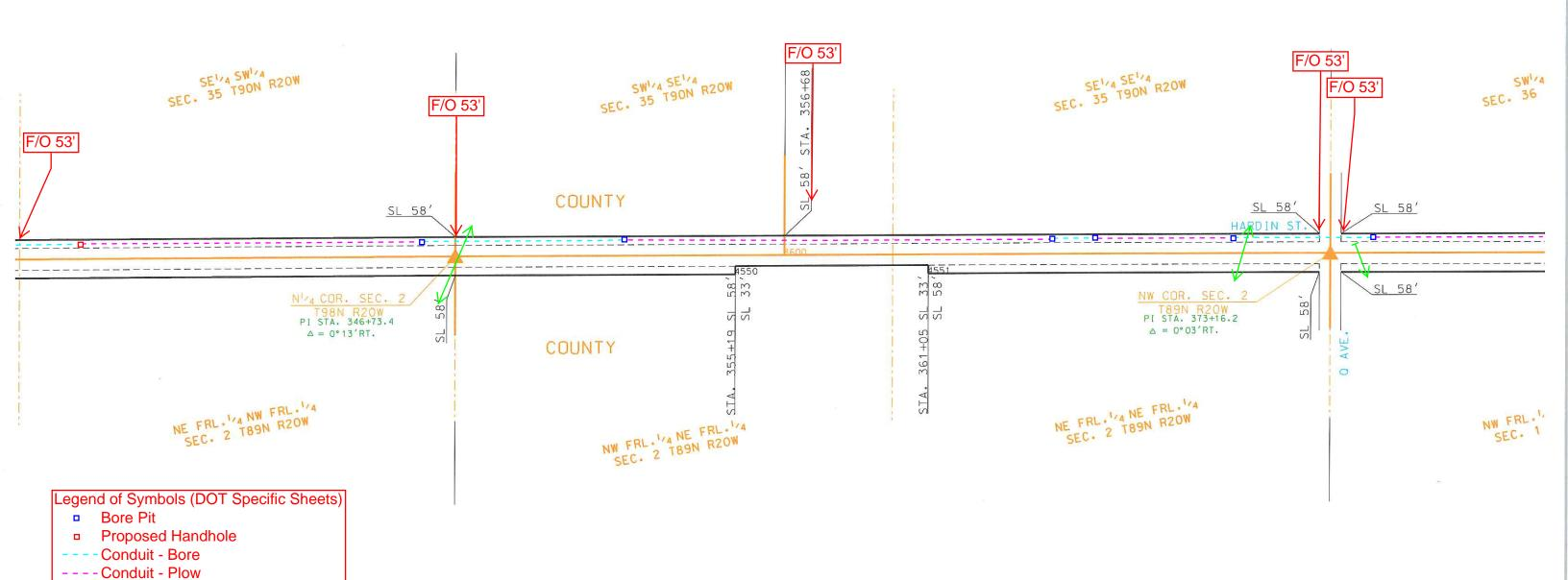


- Bore Pit
- Proposed Handhole
- ----Conduit Bore
- ---- Conduit PlowDrainage District Tile





- Bore Pit
- Proposed Handhole
- ----Conduit Bore
- ----Conduit Plow
- Drainage District Tile

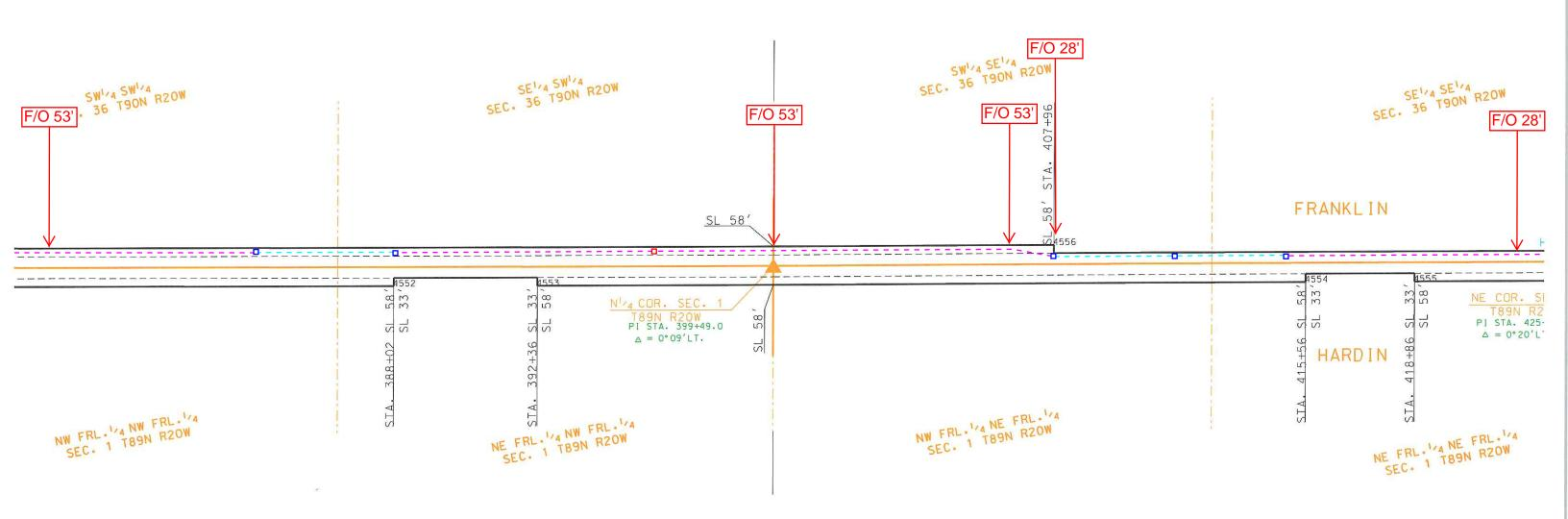


Drainage District(DD) Project Notes:

← Drainage District Tile

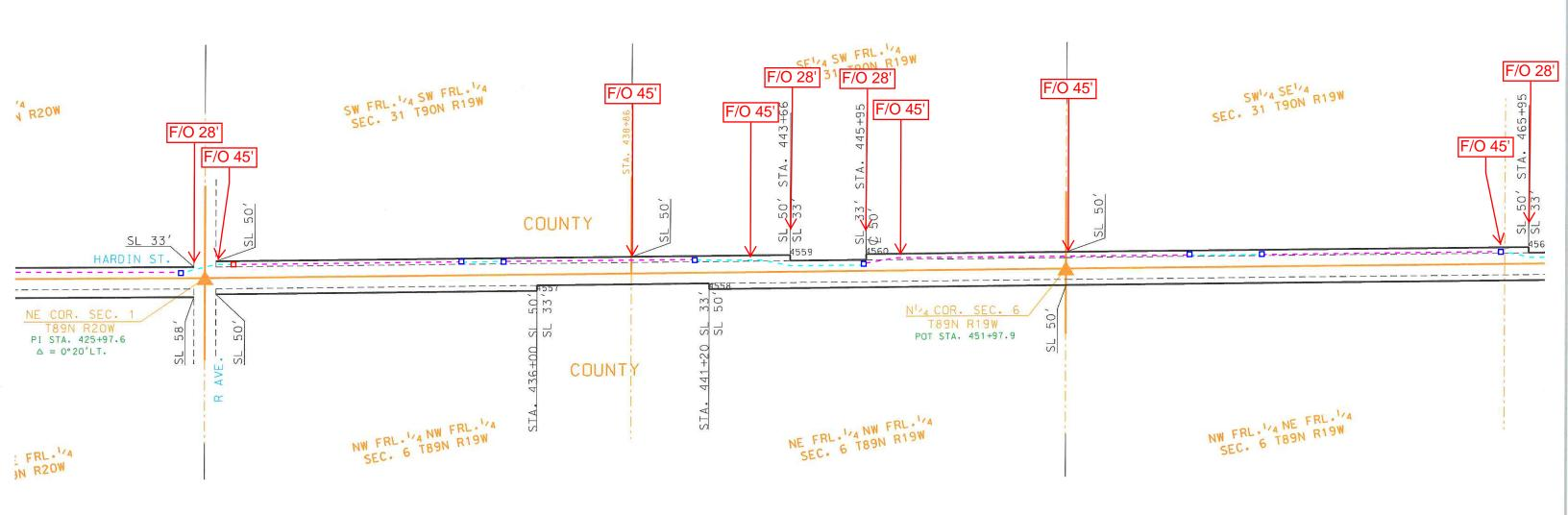
- 1. DD tiles are shown as a green arrow.
- 2. The drainage tiles shown on these plans are only shown as an approx. location and should be field located with the help of the Hardin County DD representative.
- 3. Any pothole left unattended is to be covered up until it is backfilled.
- 4. Refer to Hardin County DD office for any related questions.





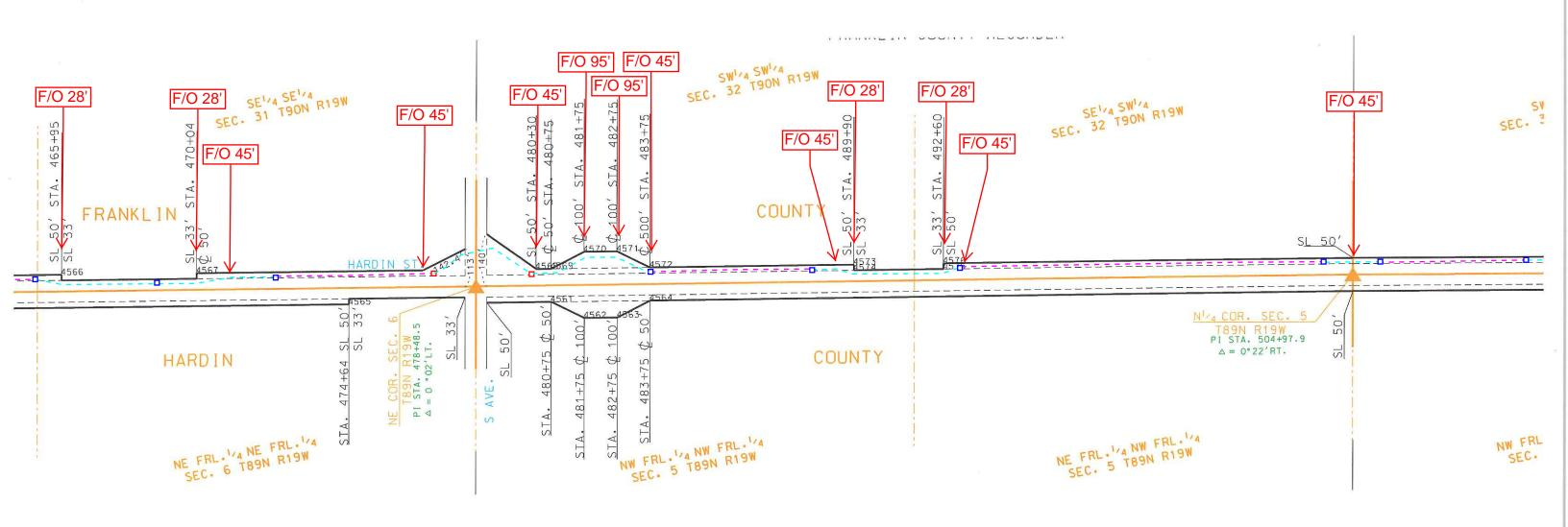
- Bore Pit
- Proposed Handhole
- ----Conduit Bore
- ----Conduit Plow
- ← Drainage District Tile





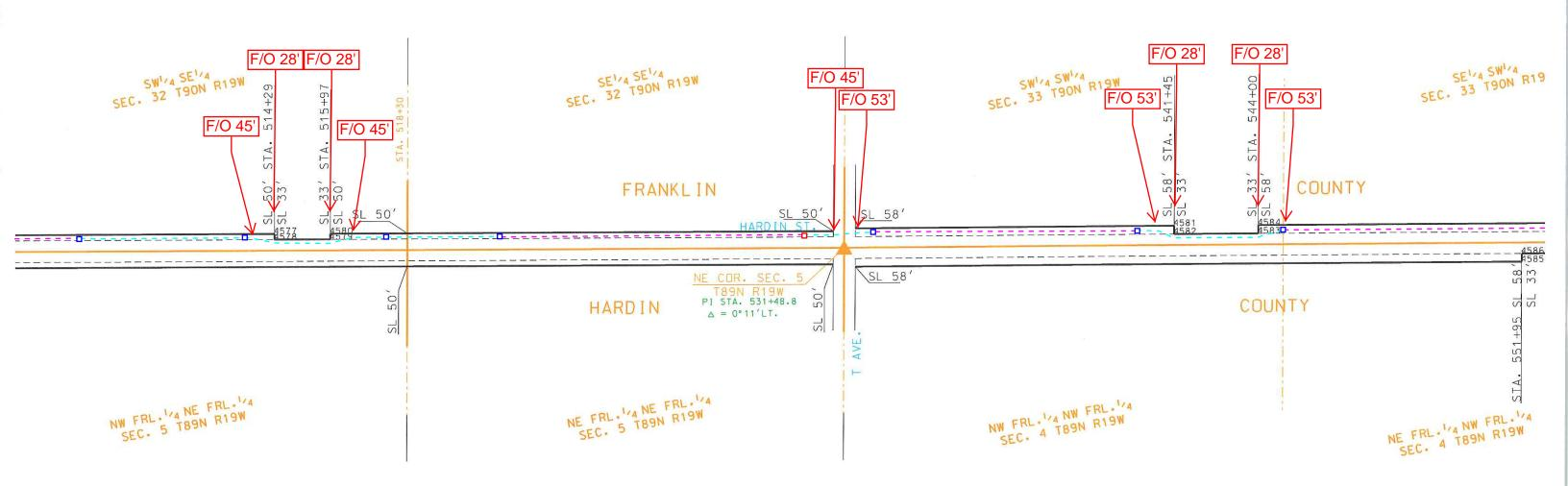
- Bore Pit
- Proposed Handhole
- ----Conduit Bore
- ----Conduit Plow
- ← Drainage District Tile





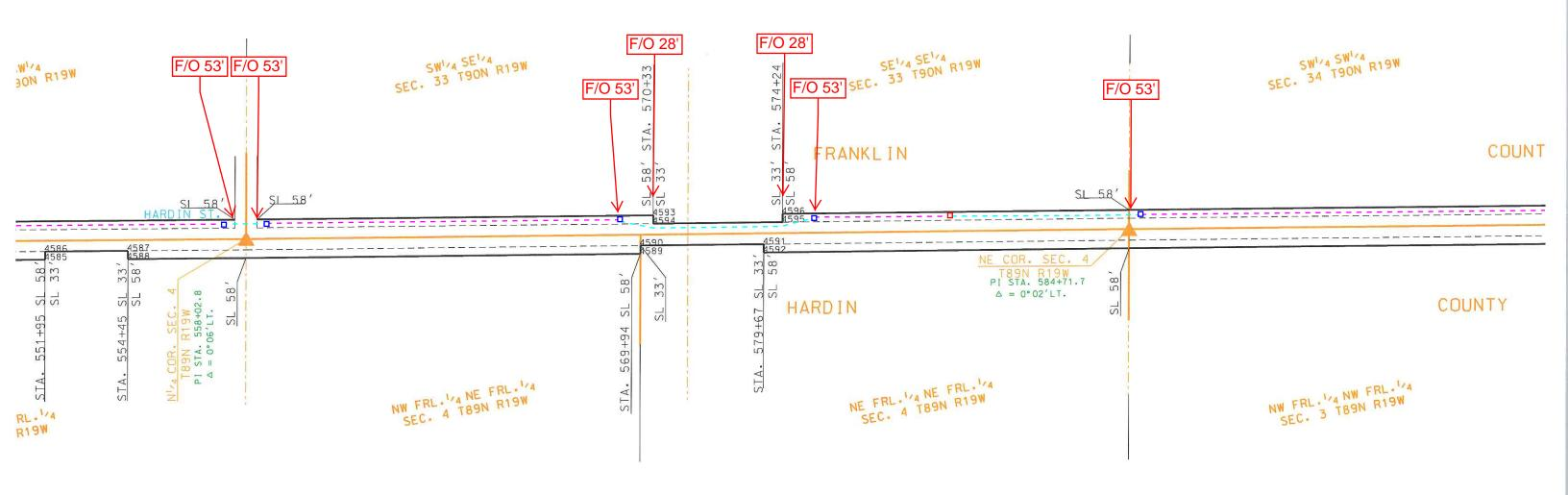
- Bore Pit
- Proposed Handhole
- ----Conduit Bore
- --- Conduit Plow
- Drainage District Tile





- Bore Pit
- Proposed Handhole
- ----Conduit Bore
- ----Conduit Plow
- ← Drainage District Tile

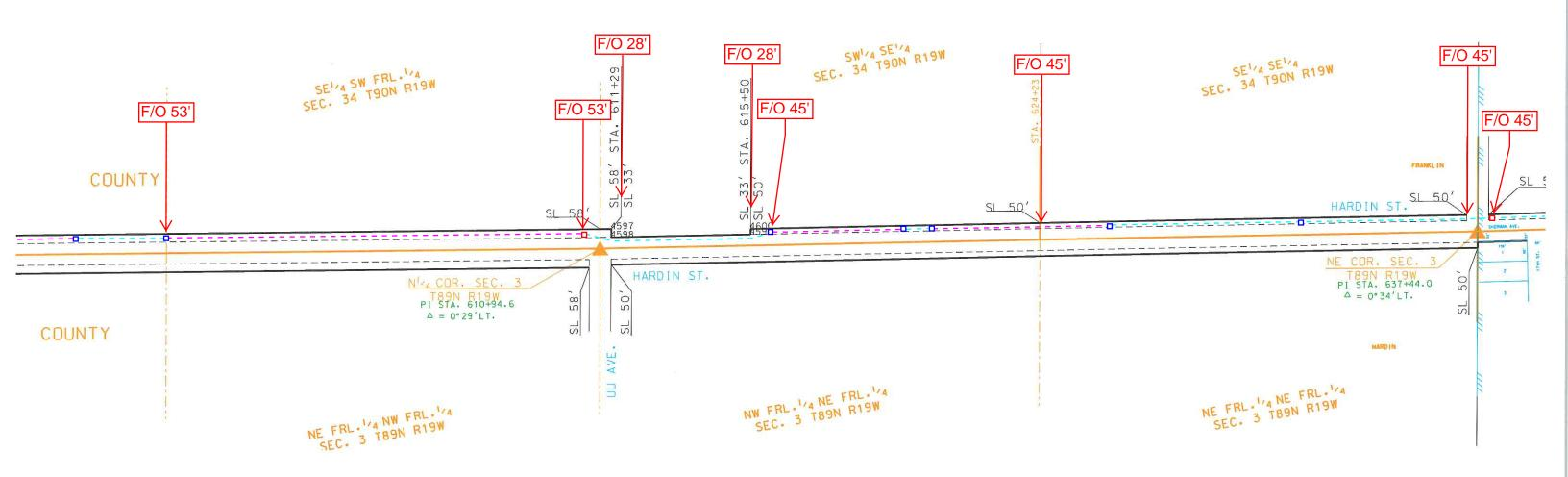




Legend of Symbols (DOT Specific Sheets) Bore Pit Proposed Handhole ----Conduit - Bore

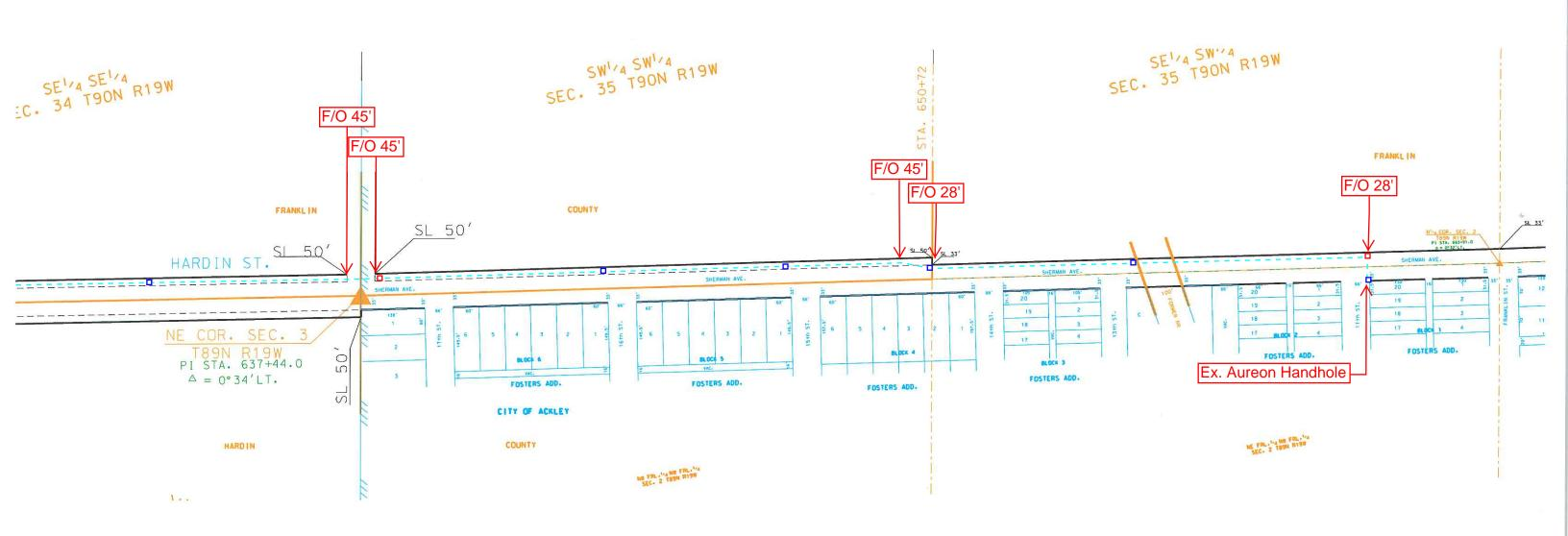
-Conduit - Plow ← Drainage District Tile





Legend of Symbols (DOT Specific Sheets) Bore Pit Proposed Handhole Conduit - Bore Conduit - Plow Drainage District Tile





- Bore Pit
- Proposed Handhole
- ----Conduit Bore
- ----Conduit Plow
- Drainage District Tile



APPLICATION AND AGREEMENT FOR USE OF HIGHWAY RIGHT-OF-WAY FOR UTILITIES ACCOMMODATION

FOR DEPARTMENT USE ONLY	1						
Permit Number	Highwa		C	county			
OOT Project Number				E	xpiration	/Completion	on Dat
PPLICANT (INDIVIDUAL OR COMPAN	()						
First Name leff	Middle Initial	Last Name Klocko			hone Nu 02-515-8		Ext.
Company Name Aureon Network Services				Р	hone Nu	mber	Ext.
Street Address 7760 Office Plaza Drive South			City/Town West Des Moines	•	State IA	ZIP Code 50266	е
e-Mail Address jeff.klocko@aureon.com		Seco	ndary e-Mail Address				
NSTALLATION TO BE ACCOMMODATE Approval is hereby requested to enter with and further described as follows. The installation shall consist of: Directional bore of (1)-1.25" HDPE concurred. Fiber count is to be 96ct single proposed plans for actual route. Traffic concurred.	luit containing (1)-armore mode armored fiber. Pro	ed fiber cable. Opposed plans w	Construction shall commenc	ce as soon a	as all perr	nits have b	een
opproval is hereby requested to enter with and further described as follows. The installation shall consist of: Directional bore of (1)-1.25" HDPE concurred. Fiber count is to be 96ct single	luit containing (1)-armore mode armored fiber. Pro	ed fiber cable. Opposed plans w	Construction shall commenc	ce as soon a	as all perr	nits have b	een
pproval is hereby requested to enter with a further described as follows. The installation shall consist of: Directional bore of (1)-1.25" HDPE concequired. Fiber count is to be 96ct single roposed plans for actual route. Traffic conditions are the shall be located as shown on the	duit containing (1)-armore mode armored fiber. Proontrol TC-202 to be used.	ed fiber cable. Opposed plans w	Construction shall commence ill occupy Hwy. 65/57 from	ce as soon an Mallard A	as all perr Ave. to 14	nits have b 4th Street.	een See
pproval is hereby requested to enter with a further described as follows. The installation shall consist of: Directional bore of (1)-1.25" HDPE concequired. Fiber count is to be 96ct single roposed plans for actual route. Traffic count is to be a full be located as shown on the ccommodation Policy for submittal commodation.	duit containing (1)-armore mode armored fiber. Proontrol TC-202 to be used.	ed fiber cable. Opposed plans w	Construction shall commence ill occupy Hwy. 65/57 from current lowa Department ition 115.8 (3).) http://www.	ce as soon an Mallard A	as all perr Ave. to 14	nits have b 4th Street.	een See
pproval is hereby requested to enter with nd further described as follows. The installation shall consist of: Directional bore of (1)-1.25" HDPE concequired. Fiber count is to be 96ct single	duit containing (1)-armore mode armored fiber. Proontrol TC-202 to be used.	ed fiber cable. Opposed plans whereto. (See nents. See Sec	Construction shall commence ill occupy Hwy. 65/57 from	ce as soon an Mallard A	as all perr Ave. to 14	nits have b 4th Street.	een See
pproval is hereby requested to enter with a further described as follows. The installation shall consist of: Directional bore of (1)-1.25" HDPE concequired. Fiber count is to be 96ct single roposed plans for actual route. Traffic count is to be 96ct single roposed plans for actual route. Traffic count is to be 96ct single roposed plans for actual route. Traffic count is to be 96ct single roposed plans for actual route. Traffic count is to be 96ct single roposed plans for actual route. Traffic count is to be 96ct single roposed plans for actual route. Traffic count is to be 96ct single roposed plans for actual route. Traffic count is to be 96ct single roposed plans for actual route. Traffic count is to be 96ct single roposed plans for actual route. Traffic count is to be 96ct single roposed plans for actual route. Traffic count is to be 96ct single roposed plans for actual route. Traffic count is to be 96ct single roposed plans for actual route. Traffic count is to be 96ct single roposed plans for actual route. Traffic count is to be 96ct single roposed plans for actual route. Traffic count is to be 96ct single roposed plans for actual route. Traffic count is to be 96ct single roposed plans for actual route. Traffic count is to be 96ct single roposed plans for actual route.	duit containing (1)-armore mode armored fiber. Proontrol TC-202 to be used.	hereto. (See nents. See Sec	Construction shall commence ill occupy Hwy. 65/57 from current lowa Department ition 115.8 (3).) http://www.	ce as soon an Mallard A	as all perr Ave. to 14	nits have b 4th Street. on Utility	een See
pproval is hereby requested to enter with a further described as follows. The installation shall consist of: Directional bore of (1)-1.25" HDPE concequired. Fiber count is to be 96ct single proposed plans for actual route. Traffic count is to be 96ct single proposed plans for actual route. Traffic count is to be 96ct single proposed plans for actual route. Traffic count is to be 96ct single proposed plans for actual route. Traffic count is to be 96ct single proposed plans for actual route. Traffic count is to be 96ct single proposed plans for actual route. Traffic count is to be 96ct single proposed plans for actual route. Traffic count is to be 96ct single proposed plans for actual route. Traffic count is to be 96ct single proposed plans for actual route. Traffic count is to be 96ct single proposed plans for actual route. Traffic count is to be 96ct single proposed plans for actual route. Traffic count is to be 96ct single proposed plans for actual route. Traffic count is to be 96ct single proposed plans for actual route. Traffic count is to be 96ct single proposed plans for actual route. Traffic count is to be 96ct single proposed plans for actual route. Traffic count is to be 96ct single proposed plans for actual route. Traffic count is to be 96ct single proposed plans for actual route. Traffic count is to be 96ct single proposed plans for actual route. Traffic count is to be 96ct single proposed plans for actual route.	duit containing (1)-armore mode armored fiber. Proontrol TC-202 to be used. detailed plan attached of detailed plan requirem ve is located in Section on Highway No.	hereto. (See nents. See Sec	Construction shall commence ill occupy Hwy. 65/57 from current lowa Department ition 115.8 (3).) http://www.	nt of Tran	as all perr Ave. to 14 asportati jov/traffic/	on Utility	een See
pproval is hereby requested to enter with and further described as follows. The installation shall consist of: Directional bore of (1)-1.25" HDPE concequired. Fiber count is to be 96ct single proposed plans for actual route. Traffic content is to be 96ct single proposed plans for actual route. Traffic concequired is a shall be located as shown on the accommodation Policy for submittal concepts.	detailed plan attached f detailed plan requirem ve is located in Section on Highway No.	hereto. (See nents. See Sec	Construction shall commence ill occupy Hwy. 65/57 from current lowa Departmention 115.8 (3).) http://www	nt of Tran	as all perr Ave. to 14 asportati jov/traffic/ (miles)	on Utility	een See Policy.

be provided to the public upon request.

The utility company, corporation, applicant, permit holder or licensee, (hereinafter referred to as the Permit applicant) agrees with the lowa Department of Transportation (hereafter referred to as the Department) that the following stipulations and those special requirements as listed on this document shall govern under this permit after it is approved by the Department.

A. General

- 1. The installation shall meet the requirements of local municipal, county, state, and federal franchise rules and regulations, regulations and directives of the Iowa State Commerce Commission; the Iowa Department of Natural Resources, all rules and regulations of the Department and any other laws or regulations applicable.
- 2. The Permit Holder shall be fully responsible for any future adjustments of the facilities within the established highway right-of-way caused by highway construction or maintenance operations.
- 3. As per Section 115.8(8) of the Utility Accommodation Policy, As-Built plans are due within 90 days after completion of construction, the utility owner shall submit to the district representative an as-built plan.
- 4. The work described in this permit shall be completed as proposed in compliance with the stipulations and special requirements within one year from the date Department approval is received for said request. Failure on the part of the Permit Holder to abide by the stipulations or in constructing the work described as stipulated and within the time frame stated shall render this agreement and request null and void. The Permit Holder also agrees to save the State of Iowa and the Department harmless of any damages or losses that may be sustained by any person, or persons, on account of the conditions and requirements of this agreement.
- 5. Non-compliance with any of the terms of the Department's policy, permit, or agreement, may be considered cause for shut-down of construction operations, revocation of the permit, or withholding of relocation reimbursement and/or withholding of future application approvals until compliance is confirmed. The cost of any work deemed necessary to be performed by the State in removal of noncomplying construction will be assessed against the Permit Holder.

B. Construction and Maintenance

- 1. The location, construction and maintenance of the utility installation covered by this application shall be in accordance with the current Department's Utility Accommodation Policy. http://www.iowadot.gov/traffic/pdfs/UtilityPolicy.pdf
- 2. Before beginning any work in the highway right-of-way, it is the responsibility of the Permit Holder to obtain an easement from the drainage district if necessary. The Department assumes no responsibility for advising the Permit Holder of each location of a drainage district crossing. It is the Permit Holder's responsibility to locate these crossings and obtain any necessary easements or permission from the drainage district. See Code of Iowa, Chapter 468 for additional information.
- 3. A copy of the approved permit shall be available on the job site at all times for examination by Department personnel.
- 4. Operations in the construction and maintenance of this utility installation shall be carried on in such a manner as to cause minimum interference to or distraction of traffic on said highway.
- 5. Traffic protection shall minimally be in accordance with Part VI of the current Manual on Uniform Traffic Control Devices for Streets and Highways. The applicant shall be responsible for correctly using traffic control devices including signs, warning lights, and channelizing devices as needed while work is in progress or the clear zone is impacted. Flagging operations are the responsibility of the applicant. The Department's TC XXX Series Standards are the preferred traffic control specification plans. http://www.iowadot.gov/design/stdplne_tc.htm
- 6. The applicant shall seed and mulch all disturbed areas within the highway right-of-way and shall be responsible for the vegetative cover until it becomes well established. Any surfaced areas such as driveways or shoulders and sodded waterways and plantings which are disturbed shall be restored to their original condition. Any damage to any other underground facilities during installation shall be repaired at the permit holder's expense.
- 7. All personnel in the highway right-of-way shall wear ANSI 107 Class 2 apparel at all times when exposed to traffic or construction equipment.
- 8. As per Policy Section 115.4(9) parking or storage in the clear zone is prohibited. When not in actual use, vehicles, equipment and materials shall not be parked or stored within the clear zone or median.
- 9. Unless specifically noted in Special Requirements section, all work performed within the right-of-way shall be restricted to 30 minutes after sunrise to 30 minutes before sunset.
- 10. Pedestals shall be placed within 12 inches of the right-of-way line.
- 11. All above and below ground appurtenances (pedestals, hydrants, drains, accesses, etc.) shall be marked with high visibility posts and signs. The minimum height requirement for the signs shall be 5 foot. Urban Roadway Sections may be exempted with department approval.

C. Liability

- 1. To the extent allowable by law, the Permit Holder agrees to indemnify, defend, and hold the Department harmless from any action or liability arising out of the design, construction, maintenance, placement of traffic control devices, inspection, or use of the Permit Holder's facilities. This agreement to indemnify, defend, and hold harmless applies to all aspects of the Department's application review and approval process, plan and construction reviews, and funding participation.
- 2. The Permit Holder shall indemnify and save harmless the State of Iowa, its agencies and employees, from any and all causes of action, suits at law or in equity, for losses, damages, claims or demands, and from any and all liability and expense of whatsoever nature, arising out of or in connection with the Permit Holder's use or occupancy of the public highway.
- 3. The State of Iowa and the Department assume no responsibility for damages to the Permit Holder's property occasioned by any construction or maintenance operations on said highway if the facilities are not located in accordance with this permit.
- 4. The State of Iowa, its agencies or employees, will be liable for expense incurred by the Permit Holder in its use and occupancy of the highway right-of-way only when negligence of the State, its agencies or employees, is the sole proximate cause of such expense. Whether in contract, tort or otherwise, the liability of the State, its agencies and employees, is limited to the reasonable, direct expense to repair damaged utilities, and in no event will such liability extend to loss of profits or business, indirect, special, consequential or incidental damages.

D. Notification

- 1. The Permit Holder is responsible for contacting **lowa One-Call (1-800-292-8989)** and request the location of all underground utilities forty-eight (48) hours before excavation. Before beginning work in the highway right-of-way, the Permit Holder shall also contact any other known utility located in the area of the proposed work.
- 2. The Permit Holder agrees to give the Department forty-eight (48) hour notice of its intention to start construction or to perform routine maintenance on the highway right-of-way. Said notice shall be made to the local DOT contact person whose name is shown on Page 3.
- 3. **511 Notification**-In accordance with lowa Code section 321.348, cities and utilities **may not obstruct or close** primary highways or primary highway extensions (State highways within city limits) **without prior consent of the lowa DOT**, except in emergency situations. Before setting up a lane closure or a vertical/horizontal restriction of any kind on a primary highway, call your local lowa DOT Maintenance garage and call the Traffic Management Center per attached documents. Except in emergency situations, a 10 day advance notice is required.

http://www.iowadot.gov/traffic/utility/pdfs/511UtilityNotification.pdf

E. Buy America

Buy America applies to relocations of utility facilities that must move due to highway projects under certain specific conditions that include reimbursable locations and relocations due to interstate projects.

Please contact the Department's District Engineering Operation Technician (EOT) for more information on Buy America requirements or visit the following link: http://www.iowadot.gov/traffic/utility/utility.html

Permit Number:	

FOR DEPARTMENT USE ONLY

Special Requirements - in addition to the stipulations above, the following special requirements shall apply to this permit:

Applicant Signature and Agreement

The undersigned have read the stipulations of this permit agreement as stated, as well as attachments which may be included, and by signing this application agree to abide by all stipulations and to complete the work as proposed in compliance with the stipulations and attachments within one year from the date Department approval is granted for said request. Failure on the part of the applicant to abide by the stipulations or to construct the work desired as stipulated and within the time frame stated shall render this agreement and request null and void. The undersigned also agrees to save harmless the State of Iowa and the Iowa Department of Transportation from any damage or Iosses that may be sustained by any person or persons on account of the conditions and requirements of this agreement.

	Name of Agent (Print or Type)	Agent/Owner (Signature	XX	Title Outside	Plant En	gineer
Ì	Name of Owner (Print or Type) Jeff Klocko			Date 3/5	5/2019	
	e-Mail Address jeff.klocko@aureon.com			,		
Ì	CITY ACTION (IF PROPOSED WORK IS WITHIN	N AN INCORPORATED (CITY, CITY ACT	ION IS REQUIRE	D)	
	"The undersigned city joins in the grants embed condition that all of the covenants and undertaking of the undersigned city and recommends action of	ngs therein running to the	Iowa Departme	nt of Transportation	n shall ir	nure to the benefit
	Recommend Approval Do N	Not Recommend Approval		х	None Re	equired
	Handwritten Signature	Title		Date		
	Type or Print Name		Authorized Office	cial for the City of		
	e-Mail Address					
i	COUNTY ACTION (IF PROPOSED WORK CROS	SSES COUNTY RIGHT-0	OF-WAY, COUN	TY ACTION IS RE	EQUIRE	0)
	"The undersigned county joins in the grants em condition that all of the covenants and undertakin of the undersigned county and recommends action Recommend Approval Do N	ngs therein running to the	Iowa Departme	nt of Transportation	n shall ir	nure to the benefit official".
ĺ	Handwritten Signature	Title		Date		
ı	Trandwritterr Signature	THE		Date		
	Type or Print Name		Authorized Office	cial for the County	of	
	e-Mail Address					
	FEDERAL HIGHWAY ADMINISTRATION ACTION	ON (WHEN REQUIRED)				
	Recommend Approval Do N	Not Recommend Approval		\boxtimes	None Re	equired
	Authorized FHWA Representative Signature				Date	
	DEPARTMENT OF TRANSPORTATION FINAL	ACTION				
		lication Denied		Permit Number:		
	Authorized Highway District Representative	Signature			Date	
l	e-Mail Address			l		
	Notice of intention to commence activities on the hig actually commencing the activities as herein granted Transportation representative. Except in emergencies	d by this approved applicati	on. Notice is to be	e given to the follov	ving Iowa	
	Local DOT Contact Person (Type or Print Name)				Phone	e Number
	Street Address		City/Town		State IA	ZIP Code
٠	e-Mail Address					




Site Plan & Attachments Checklist for IDOT Utilities Accommodation Permit

\checkmark	Plans showing IADOT Highway Centerline, Highway Number, DOT Stationing and Milepost are required.
\checkmark	Visible orientation (North Arrow) and identifying landmarks are required.
\checkmark	Clearly identify Right Of Way (ROW) line with horizontal distance from highway centerline shown, including all breakpoints and changes in the ROW distances.
\checkmark	Provide Iowa One Call design request information. (Minimally, the list of utilitities)
\checkmark	List all of the existing utilities in the installation area. Describe how your installation will address existing utilities that are in conflict, and show all observable existing features, such as power poles, pedestals, markers, handholes, trees, etc.
\checkmark	Show all Construction features/Bore Pits with the running line and horizontal distance from roadway edge or centerline. (showing Clear Zone compliance) http://www.iowadot.gov/traffic/pdfs/UtilityPolicy.pdf
\checkmark	Show the start/stop stationing and depths or elevations for all bores, longitudinal and transverse.
\checkmark	Show the start/stop stationing and depths or elevations for all plowing locations.
\checkmark	Show easing start/stop locations, lengths, diameter, and material if easings are used.
✓	Show all facilities that are to be installed on the site plan. This includes pedestals, wire, conduit, poles, guy anchors, junction boxes, handholes and manholes. ALL MUST BE REFERENCED BY DOT Stationing and distance from centerline.
\checkmark	Show where installation starts and stops, leaves ROW, stops at existing pedestal, pole, etc. Use IADOT stationing and distance from centerline of the start and stops.
\checkmark	Identify any physical focal points, posts, pedestals, shutoffs, overflow valves, hydrants, etc.
\checkmark	Describe any other work to accomplish installation before, during and/or after installation, including: removal of brush/trees, removal of underbuild, construction of access, fence removal, fence replacement, etc.
\checkmark	Identify unusual issues to be pointed out on the site plan. CLARITY IS THE KEY, we can't assume you will do it if it is not shown in the plan.
	<u>Attachments</u>
	Proper Traffic Control Standards (IADOT TCxxx Series Standard plans preferred) Available at - http://www.iowadot.gov/design/stdplne_tc.htm
	Required Height / Depth Typical (Supplied by the Department)
	Tile Repair Guide (Rural Locations) (Supplied by the Department)
	Special Seeding Requirements and Erosion Control (Supplied by the Department)
	511 Lane Restriction Requirements (If lane restriction is anticipated) (Supplied by the Department)
	If paper applications are submitted, at least 2 sets of site plans (11 x 17 preferred) and 1 original of the permit application with all original signatures (Scanned and emailed copies are accepted)


ALL ITEMS MUST BE LEGIBLE FOR REVIEW AND FOR RESCANNING PURPOSES

Minimum Policy Requirements Rural Section Non-Freeway Highway




Utilities shall be locted between the toe of foreslope and the highway row line. Utilities should be located as near to the highway row line as practical. See Utility Policy, Section 115.13 for further details. Notes:


Minimum Policy Requirements Urban Section Non - Freeway Highway



Notes: Utilities shall be located between back of curb and the highway row. Utilities should be located as near to the highway row line as practical. See Utility Policy, Section 115.13 for further details.

Tile Line Repair Guideline





Note:

Replacement of drainage tile shall be accomplished so as to cause the minimum of disturbance to existing field tile. The repaired drainage tile shall be left in a functional condition with special emphasis placed on maintaining existing flow line elevations.

(A)= A minimum of 24" shall be excavated outside the normal utility trench wall or such greater width as may be required to expose a minimum of 12" of undamaged drain tile.

REPL	ACE	MENT	SCH	HEDU	LE -	CA	SE '	Α'		
Existing Tile ①	4	6	8	10	12	15	18	21	24	>24
Proposed Subdrain Size										
Concrete Pipe	SET	5.	12	15	15	18	21	24	30	D+6"
Coated C.M.P.	10	12	15	18	21	24	30	36	36	*

* Replacement sizes provide equivalent capacity based on 6'' settlement assumming a 0.20% slope with n = 0.013 for concrete pipe and n = 0.025 for corrugated pipe (Manning Formula)

NOTES:


Tile lines disturbed within the right-of-way (outside the Roadway Embankment Area \star) limits shall be repaired as follows:

May be repaired with schedule 40 PVC pipe of compatible size or in accordance with the replacement schedule-case 'A' as listed above. Replacement with schedule 40 PVC pipe shall require using a connecting device of a Femco plain and plain flexible pipe coupling or equal.


Tile lines disturbed within the "Roadway Embankment Area" shall be replaced in accordance with the replacement schedule - case 'A' stated above and as follows:

()Concrete collar to be placed around joint where existing tile line and corrugated aluminized metal pipe connect.

- Minimum length of corrugated metal pipe shall be 4 feet. Minimum length of 2 feet on each side of the tile line break location.
- ③Trench shall be backfilled with 8 inches loose material, compacted to 6 inches with a minimum of 95% compaction of natural density.
 - A. Backfill and compact area around drain tile to be completed by hand until new tile is completely covered. Remainder of the trench shall be backfilled by acceptable methods.
 - B. Area shall require inspection by the Iowa Department of Transportation inspectors or their designated personnel prior to backfilling of trench.
- * "Roadway Embankment Area" is defined as the area lying between the foreslopes of a two-lane roadway and from near foreslope to far foreslope of a four lane roadway.








- Bore Pit
- Proposed Handhole
- Conduit Bore
- --- Conduit Plow
- ← Drainage District Tile

Drainage District(DD) Project Notes:

- 1. The DD tiles shown on these plans are only shown as an approx. location and should be field located with the help of the Hardin County DD representative.
- 2. Any potholed tile left unattended is to be covered up until it is backfilled.
- 3. Refer to Hardin County DD office for any related questions.




- Bore Pit
- Proposed Handhole
- ----Conduit Bore
- ----Conduit Plow
- Drainage District Tile

Drainage District(DD) Project Notes:


- 1. DD tiles are shown as a green arrow.
- 2. The drainage tiles shown on these plans are only shown as an approx. location and should be field located with the help of the Hardin County DD representative.
- 3. Any pothole left unattended is to be covered up until it is backfilled.
- 4. Refer to Hardin County DD office for any related questions.






- Bore Pit
- Proposed Handhole
- ----Conduit Bore
- ----Conduit Plow
- ← Drainage District Tile



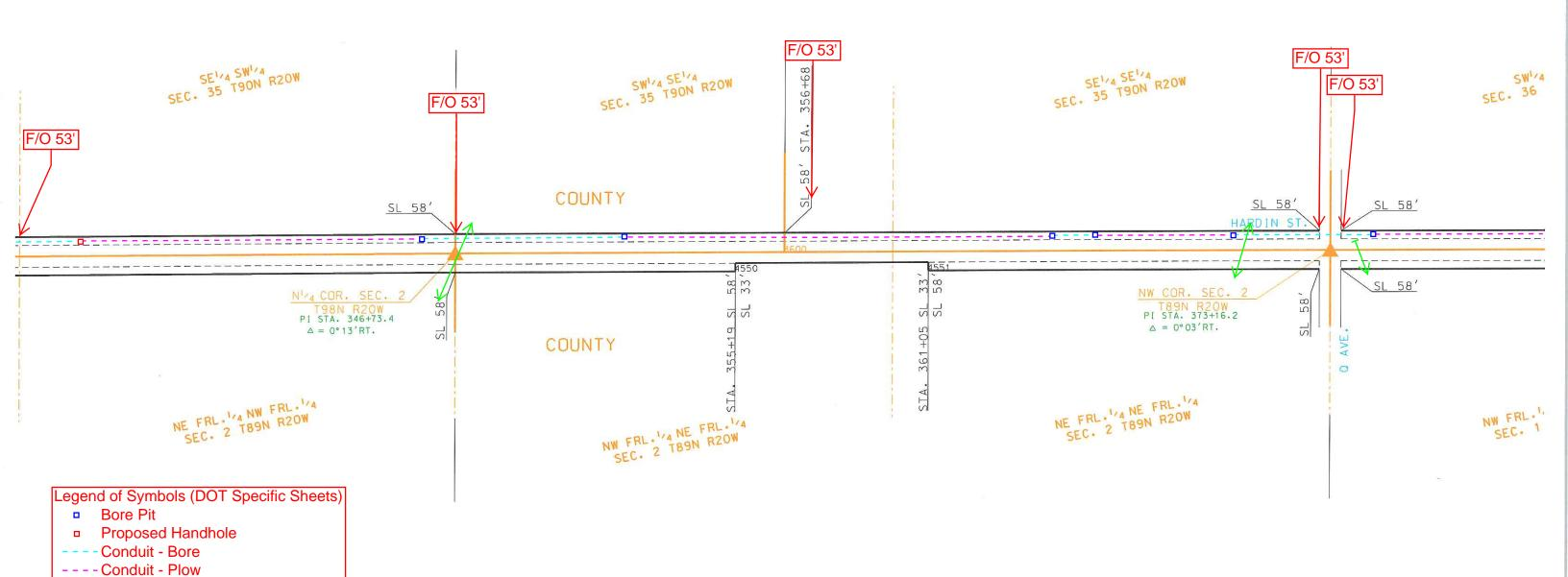


- Bore Pit
- Proposed Handhole
- ----Conduit Bore
- ---- Conduit PlowDrainage District Tile





- Bore Pit
- Proposed Handhole
- ----Conduit Bore
- ----Conduit Plow
- Drainage District Tile




Drainage District(DD) Project Notes:

← Drainage District Tile


- 1. DD tiles are shown as a green arrow.
- 2. The drainage tiles shown on these plans are only shown as an approx. location and should be field located with the help of the Hardin County DD representative.
- 3. Any pothole left unattended is to be covered up until it is backfilled.
- 4. Refer to Hardin County DD office for any related questions.






- Bore Pit
- Proposed Handhole
- ----Conduit Bore
- ----Conduit Plow
- ← Drainage District Tile






- Bore Pit
- Proposed Handhole
- ----Conduit Bore
- ----Conduit Plow
- ← Drainage District Tile






- Bore Pit
- Proposed Handhole
- ----Conduit Bore
- --- Conduit Plow
- Drainage District Tile





- Bore Pit
- Proposed Handhole
- ----Conduit Bore
- ----Conduit Plow
- ← Drainage District Tile






Legend of Symbols (DOT Specific Sheets) Bore Pit Proposed Handhole ----Conduit - Bore


-Conduit - Plow ← Drainage District Tile





Legend of Symbols (DOT Specific Sheets) Bore Pit Proposed Handhole Conduit - Bore Conduit - Plow Drainage District Tile





- Bore Pit
- Proposed Handhole
- ----Conduit Bore
- ----Conduit Plow
- Drainage District Tile

19,

FEBRUARY

DATE

LETTING

STE ACEMENT Δ. Ш ~

SECTION 404 PERMIT AND CONDITIONS

CONSTRUCT THIS PROJECT ACCORDING TO THE REQUIREMENTS OF U.S. ARMY CORPS OF ENGINEERS NATIONWIDE PERMIT NO. 14, PERMIT NO. CEMVR-OD-P-2018-1098. A COPY OF THIS PERMIT IS AVAILABLE FROM THE IOWA DOT WEBSITE (http://www.envpermits.iowadot.gov/). THE U.S. ARMY CORPS OF ENGINEERS RESERVES THE RIGHT TO VISIT THE SITE WITHOUT PRIOR NOTICE.

IOWA DEPARTMENT OF NATURAL RESOURCES REVIEW OR APPROVAL IS NOT REQUIRED ON THIS PROJECT.

THIS PROJECT DOES NOT REQUIRE A POLLUTION PREVENTION PLAN.

UTILITY CONTACTS				
UTILITY	PHONE#			
FIBER OPTIC	CENTURYLINK	720-578-8090		

IOWA DEPARTMENT OF TRANSPORTATION

HIGHWAY DIVISION PLANS OF PROPOSED IMPROVEMENT ON THE

FARM TO MARKET SYSTEM HARDIN COUNTY

BRIDGE REPLACEMENT-OTHER

ON OO AVE.: OVER SCHOOL CREEK, FROM COUNTY HIGHWAY D15 SOUTH 0.10 MILE

REFER TO THE PROPOSAL FORM FOR LIST OF APPLICABLE SPECIFICATIONS.

PROJECT TRAFFIC CONTROL PLAN

THIS ROAD WILL BE CLOSED TO THROUGH TRAFFIC DURING CONSTRUCTION. LOCAL TRAFFIC TO ADJACENT PROPERTIES WILL BE MAINTAINED. ALL BARICADES, SIGNS, AND SAFETY CLOSURES SHALL BE FURNISHED, PLACED, AND MAINTAINED BY THE CONTRACTOR

TRAFFIC CONTROL DEVICES, PROCEDURES, LAYOUTS, SIGNING, AND PAVEMENT. MARKINGS INSTALLED WITHIN THE LIMITS OF THIS PROJECT SHALL CONFORM TO THE "MANUAL ON UNIFORM TAFFIC CONTROL DEVICES FOR STREETS AND HIGHWAYS" AS ADOPTED BY THE DEPARTMENT PER 761 OF THE IOWA ADMINISTRATIVE CODE (IAC) CHAPTER 130.

TRAFFIC WILL BE MAINTAINED ON A DETOUR ROUTE. HARDIN COUNTY WILL PROVIDE, MAINTAIN, AND REMOVE DETOUR ROUTE.

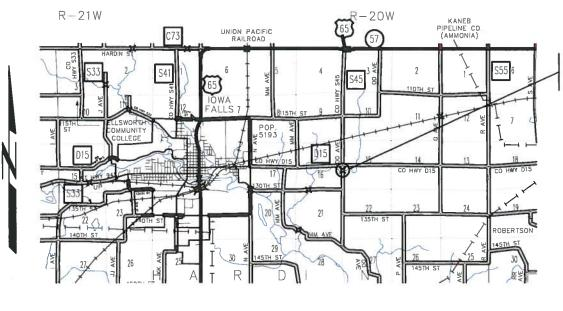
2013 AADT 90 V.P.D.

ALL SHOP DRAWINGS AND FALSEWORK DRAWINGS THAT REQUIRE APPROVAL SHALL BE SUBMITTED TO AND SIGNED BY A LICENSED ENGINEER. THE APPROVED DRAWINGS SHALL THEN BE SUBMITTED TO HARDIN COUNTY ENGINEERS OFFICE, FOR REVIEW AND APPROVAL

ELDORA, IA 50827 TELEPHONE: 641.858.5058

SHOP DRAWINGS SHALL BE INDEPENDENT DRAWINGS WITH ADEQUATE DIMENSIONING FOR FABRICATION OF INDIVIDUAL PIECES OF EACH COMPONENT. PHOTOCOPIES OF PLAN DRAWINGS AND NON-CONTRACTOR

THESE DRAWINGS SHALL NOT BE SENT TO IOWA D.O.T. OFFICE OF BRIDGES AND STRUCTURES.



LOCATION MAP SCALE

PROPOSED SINGLE 12' x 12' x 46' PRECAST RCB CULVERT NO SKEW



INDEX OF SHEETS NO. **DESCRIPTION** 1 **TITLE SHEET ESTIMATE OF QUANTITIES AND REFERENCE NOTES** PLAN AND PROFILE 3 GENERAL PLAN **TYPICALS** SHOP DRAWING SUBMITTAL SHEET

PROJECT NUMBER: FM-CO42(94)--55-42

MILEAGE SUMMARY							
DIV.	LOCATION	LIN.FT.	MILES				
	STA 19+15 TO STA 23+15 CULVERT AT STA. 21+11	400.0	0.076				
	TOTAL PROJECT		0.076				

STANDARD ROAD PLANS						
THE FOLLOV	VING STANDARD PLA	NS SHALL BE CONSIDERED APP	LICABLE TO CONSTRU	ICTION WORK ON THIS PROJECT	ī	
DENTIFICATION DATE IDENTIFICATION DATE IDENTIFICATION DATE						
EC-204	04-18-17	EW-401	10-20-2015			
EW-101	10-17-17	EW-402	04-18-17			
EW102	10-20-15	TC-252	04-19-16			

	SINGLE PRECAST RCB CULVERT STANDARDS								
	THE FOLLOWING CULVERT STANDARDS SHALL BE CONSIDERED APPLICABLE TO CONSTRUCTION WORK ON THIS PROJECT.								
	STANDARD	DATE ISSUED	LATEST REVISION						
	PRCB G1-13	JANUARY 2013	07-2016						
•	PRCB G2-13	JANUARY 2013	07-2016						
	PRCB 12-13	JANUARY 2013	-						
	PES 1-13-T1	JANUARY 2013	07-2016						
	PES 1-13-T3	JANUARY 2013	07-2016						
	PES 4-13	JANUARY 2013	-						



TAYLOR CASEY ROLL 23210

hereby certify that this engineering document was prepared by me or under my direct personal supervision and that I am a duly under the laws of the State of low

Taylor Casey Roll

My license renewal date is: December 31, 2019 Pages or sheets covered by this seal: Sheets 1 thru 6

FHWA NO. 176580

HARDIN COUNTY

PROJECT NUMBER: FM-CO42(94)--55-42

SHEET 1 OF 6

Box Single Culvert Replacement ounty Hardin CB

Project Traffic Control Plan:

This road will be closed to through traffic during construction. Local traffic to adjacent properties will be maintained as provided for in Article 1107.08 of the the current Standard Specifications. The Contractor will provide and maintain all traffic control

Traffic control devices, procedures, layouts, signing, and pavement markings installed within the limits of this project shall conform to the "Manual on Uniform Traffic Control Devices for Streets and Highways" as adopted by the Department per 761 of the Iowa Administrative Code (IAC) chapter 130.

19,

Feb

Letting Date

The Contractor shall furnish a shop drawing of the precast box culvert to the Engineer's Office at 708 16th Street, Eldora, IA for approval. The shop drawing must be designed by a licensed professional engineer.

Iowa

Department of Transportation

Highway Division

Plans of Proposed Improvement on the

Farm-to-Market System

Hardin County
RCB Culvert Replacement -Single Box
FM-C042(95)--55-42
on KK Avenue, over D.D. 48 from Co. Hwy. D41 North 1.25 Miles

Ellis Township (S-22, T-88N, R-21W)

Refer to the Proposal Form for list of applicable specifications

Construct this project according to the requirements of U.S. Army Corps of Engineers Nationwide Permit 14, Permit No. CEMVR-OD-P-2018-1129.

A copy of this permit is available from the Iowa DOT website (http://www.envpermits.iowadot.gov/). The U.S. Army Corps of Engineers reserves the right to visit the site without prior notice.

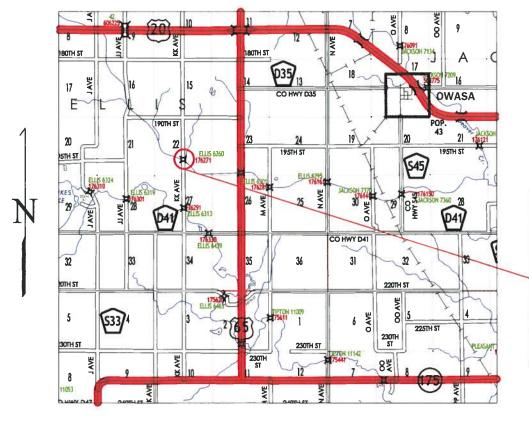
Project Number: FM-C042(95)--55-42

Index of Sheets

No. Description

۱o.	De	scription			
1 2 3 4 5 6 7	Est Ger Cul Ty _l Pla	e Page imated Quantities, Reference & Road Standards neral Notes evert Notes pical Sections n & Profile pp Drawing Submittal		· (*	58/Fax:(641)85
		Mileage Summary			3-50
Div. Location Lin. Ft. Miles					
I		Sta 13+50 to 16+00	250	0.047	ne:(641)
		Total Project	250	0.047	/Phoi
					Street, Eldora, IA 50627/Phone:(641)858-5058/Fax:(641)858-

Approved





FHWA # 176271 Station 14+66.48 B.O.P. STA. 13+50 E.O.P. STA. 16+00 Proposed Single 40' x 12' x 10' **Precast Concrete Box Culvert**

30° Skew 40'-8" Back-to-Back of Parapet

Utilit	ies	Taylor
Company	Contact Information	
Centurylink	(800) 778-9140	
Midland Power Cooperative	(515) 386-4111	777000







or under my direct personal supervision and that I am a duly

icense Number: 23210 My license renewal date is December 31, 2019.

Pages or sheets covered by this seal: 1-7

LOCATION MAP NOT TO SCALE (REFERENCE ONLY) 2013 AADT 35 V.P.D.

6th

Office/

Engineer's

County

Hardin

CONTRACT

Letting Date: Feb 19, 2019 10:00 A.M. Contract ID: 42-C042-094 Call Order No.: 004

County: HARDIN Project Engineer: HARDIN COUNTY ENGINEER

Cost Center: 801000 Object Code: 890 DBE Commitment: \$0.00

Contract Work Type: RCB CULVERT REPLACEMENT - SINGLE BOX

This agreement made and entered by and between the Contracting Authority,

BOARD OF SUPERVISORS OF HARDIN COUNTY

and Contractor, WEIDEMANN INC.

Vendor ID: WE260 City: DOWS State: IA

It is agreed that the notice and instructions to bidders, the proposal filed by the Contractor, the specifications, the plan, if any, for project(s) listed herein, together with Contractor's performance bond, are made a part hereof and together with this instrument constitute the contract. This contract contains all of the terms and conditions agreed upon by the parties hereto.

Contractor, for and in considerations of \$___321,710.49__ payable as set forth in the specifications constituting a part of this contract, agrees to construct various items of work and/or provide various materials or supplies in accordance with the plans and specifications therefore, and in the locations designated in the Notice to Bidders.

Contractor certifies by signature on this contract, under pain of penalties for false certification, that the Contractor has complied with Iowa Code Section 452A.17(8) as amended, if applicable, and Iowa Code Section 91C.5 (Public Registration Number), if applicable.

In consideration of the foregoing, Contracting authority hereby agrees to pay the Contractor promptly and according to the requirements of the specifications the amounts set fourth, subject to the conditions as set forth in the specifications.

It is further understood and agreed that the above work shall also be commenced or completed in accordance with Contract Time of this Contract and assigned Notes.

To accomplish the purpose herein expressed, the Contracting authority and Contractor have signed this and one other identical instrument.

For Federal-Aid Contracts the Contractor certifies that each subcontract is evidenced in writing and that it contains all pertinent provisions and requirements of the contract.





Page 1 of 4

Contract Project(s)

Letting Date: Feb 19, 2019 10:00 A.M.

Project Number: FM-C042(94)--55-42County:HARDINProject Work Type: RCB CULVERT REPLACEMENT -Accounting ID:35747

SINGLE BOX

Location: On OO Ave. Over School Creek from Co. Highway D15 South .1 0 Miles on WLINE S15

T89 R20
Route: OO Avenue

Non-Federal Aid - Predetermined Wages are not in Effect

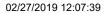
Project Number: FM-C042(95)--55-42County:HARDINProject Work Type: RCB CULVERT REPLACEMENT -Accounting ID:35748

SINGLE BOX

Location: On KK AVE Over D.D. 48 from Co Hwy D41 North 1.25 Miles S 22 T88 R21

Route: KK Avenue

Non-Federal Aid - Predetermined Wages are not in Effect





AASHTOWare Project™ Version 4.1 Revision 030

Page 2 of 4

Contract Time

Letting Date: Feb 19, 2019 10:00 A.M.

Site ID	Site Details			Liquidated Damages
00	Late Start Date	08/19/2019	40 WORK DAYS	\$1,000.00

.

^{(*) -} Indicates Cost Plus Time Site. See Schedule of Items for Cost Per Unit



02/27/2019 12:07:39

AASHTOWare Project™ Version 4.1 Revision 030

Page 3 of 4

Notes

Contracts ID: 42-C042-094 Call Order No.: 004

Letting Date: Feb 19, 2019 10:00 A.M.

Notes:

There are no notes for this contract.



02/27/2019 12:07:39

AASHTOWare Project™ Version 4.1 Revision 030

Page 4 of 4

Contract Addenda

Letting Date: Feb 19, 2019 10:00 A.M.

No Addenda for this Contract.



Contract Specifications List

Page 1 of 2

Letting Date: February 19, 2019 10:00 A.M.

Note	Description
001.2015	*** STANDARD SPECIFICATIONS SERIES 2015 *** The lowa Department of Transportation STANDARD SPECIFICATIONS FOR HIGHWAY AND BRIDGE CONSTRUCTION, SERIES 2015, plus applicable General Supplemental Specifications, Developmental Specifications, Supplemental Specifications AND Special Provisions shall apply to construction work on this contract.
005.0014	DIGITAL SIGNING OF CONTRACT AND PERFORMANCE BOND THROUGH DOC EXPRESS The winning bidder will be required to use Doc Express to provide digital signatures to both the Contract (Form 650019, 05-13) and Performance Bond (Form 181419, 01-12) and to submit completed and signed additional required documents to complete award of the contract.
	The winning bidder will be provided detailed instructions to complete the contract signing through Doc Express.
	Costs for complying with this requirement shall be considered incidental to the project. No separate payment will be made.



Contract Specifications List

Page 2 of 2

Letting Date: February 19, 2019 10:00 A.M.

005.15007.01 *** REVISIONS TO GS-15007 ***

1102.11, D.

Replace the Article:

A Contractor's Annual Bid Bond (Form 650043) may also be used for the proposal guaranty in lieu of that specified above, using the electronic bid bond verification feature authorized by the Department. Annual Bid Bonds will be declared invalid and bid proposals will not be considered if any of the following items are omitted or incorrect:

- Name of Contractor
- Digital Signature of Contractor: In the case of joint venture bid, all Contractors shall sign.
- · Date of signature
- Name of Surety Company
- Digital Signature of Surety (if Surety's limitation is less than the amount of the bid bond, a certificate of reinsurance shall be attached).
- Expiration Date of Bond shall not exceed 365 calendar days from the effective date of bond.

500.01 *** WINTER WORK ***

The free time allowed between November 15 and April 1 will not be permitted on this project. The Contractor shall work during the winter on all working days as defined in Article 1101.03 'Working Day'.

GS-15007 GENERAL SUPPLEMENTAL SPECIFICATIONS FOR HIGHWAY AND BRIDGE

CONSTRUCTION



Page 1 of 4

Contract ID: 42-C042-094

Awarded Vendor: WE260 WEIDEMANN INC.

SECTION 0001 Items for a 12' x 12' x 46' Precast Concrete Box Culvert - (94) \$163,109.59

Alt Set ID: Alt Mbr ID:

Contract Line	Item Number	Item Quantity	Unit Price	Bid Amount
Number	Item Description	and Units	Dollars Cent	ts Dollars Cents
0010	2101-0850001 CLEARING AND GRUBBING	0.200 ACRE	2,000.00	400.00
0020	2102-0425070 SPECIAL BACKFILL	990.000 TON	24.35	24,106.50
0030	2104-2710020 EXCAVATION, CLASS 10, CHANNEL	75.000 CY	3.00	225.00
0040	2105-8425015 TOPSOIL, STRIP, SALVAGE AND SPREAD	130.000 CY	10.00	1,300.00
0050	2210-0475290 MACADAM STONE BASE	64.400 TON	33.85	2,179.94
0060	2312-8260051 GRANULAR SURFACING ON ROAD, CLASS A CRUSHED STONE	385.000 TON	21.35	8,219.75
0070	2401-6745625 REMOVAL OF EXISTING BRIDGE	LUMP SUM		3,500.00
0080	2402-2720000 EXCAVATION, CLASS 20	330.000 CY	8.00	2,640.00
0090	2402-2725005 FOUNDATION TREATMENT MATERIAL	72.700 TON	33.85	2,460.90
0100	2415-2111212 PRECAST CONCRETE BOX CULVERT, 12 FT. X 12 FT.	46.000 LF	1,000.00	46,000.00
0110	2415-2201212 PRECAST CONCRETE BOX CULVERT STRAIGHT END SECTION, 12 FT. X 12 FT.	2.000 EACH	28,600.00	57,200.00
0120	2418-0000010 TEMPORARY STREAM DIVERSION	1.000 EACH	3,000.00	3,000.00



Page 2 of 4

Contract ID: 42-C042-094

Awarded Vendor: WE260 WEIDEMANN INC.

SECTION 0001 Items for a 12' x 12' x 46' Precast Concrete Box Culvert - (94) \$163,109.59

Alt Set ID: Alt Mbr ID:

Contract Line	Item Number	Item Quantity	Unit Price Dollars Cents		Bid Amount	
Number	Item Description	and Units			Dollars	Cents
0130	2507-3250005 ENGINEERING FABRIC	160.000 SY	3.00			480.00
0140	2507-6800061 REVETMENT, CLASS E	150.000 TON	37.85			5,677.50
0150	2518-6910000 SAFETY CLOSURE	4.000 EACH	80.00			320.00
0160	2528-8445110 TRAFFIC CONTROL	LUMP SUM				1,900.00
0170	2533-4980005 MOBILIZATION	LUMP SUM				3,500.00



Page 3 of 4

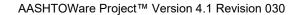
Contract ID: 42-C042-094

Awarded Vendor: WE260 WEIDEMANN INC.

Items for a Single 12' x 10' x 40' Precast Reinforced Concrete Box Culvert - (95) SECTION 0002 \$158,600.90

Alt Set ID: Alt Mbr ID:

Contract Line	Item Number	Item Quantity	Unit Price	Bid Amount
Number	Item Description	and Units	Dollars Cents	Dollars Cents
0180	2102-0425070 SPECIAL BACKFILL	855.900 TON	24.85	21,269.12
0190	2104-2710020 EXCAVATION, CLASS 10, CHANNEL	100.000 CY	3.00	300.00
0200	2105-8425015 TOPSOIL, STRIP, SALVAGE AND SPREAD	44.400 CY	10.00	444.00
0210	2312-8260051 GRANULAR SURFACING ON ROAD, CLASS A CRUSHED STONE	642.000 TON	21.80	13,995.60
0220	2401-6745625 REMOVAL OF EXISTING BRIDGE	LUMP SUM		3,000.00
0230	2402-2720000 EXCAVATION, CLASS 20	916.000 CY	6.00	5,496.00
0240	2402-2721000 EXCAVATION, CLASS 21	11.000 CY	65.00	715.00
0250	2402-2725005 FOUNDATION TREATMENT MATERIAL	45.800 TON	34.30	1,570.94
0260	2415-2111210 PRECAST CONCRETE BOX CULVERT, 12 FT. X 10 FT.	40.000 LF	960.00	38,400.00
0270	2415-2201210 PRECAST CONCRETE BOX CULVERT STRAIGHT END SECTION, 12 FT. X 10 FT.	2.000 EACH	28,478.00	56,956.00
0280	2418-0000010 TEMPORARY STREAM DIVERSION	1.000 EACH	3,000.00	3,000.00
0290	2507-3250005 ENGINEERING FABRIC	189.500 SY	3.00	568.50





Page 4 of 4

Contract ID: 42-C042-094

WEIDEMANN INC. Awarded Vendor: WE260

Items for a Single 12' x 10' x 40' Precast Reinforced Concrete Box Culvert - (95) SECTION 0002 \$158,600.90

Alt Set ID: Alt Mbr ID:

Contract Line	Item Number	Item Quantity	Unit Price Dollars Cents		Bid Amount			
Number	Item Description	and Units			Dollars	Cents		
0300	2507-6800061 REVETMENT, CLASS E	187.600 TON	38.65		38.65			7,250.74
0310	2518-6910000 SAFETY CLOSURE	2.000 EACH	105.	00		210.00		
0320	2528-8445110 TRAFFIC CONTROL	LUMP SUM				2,025.00		
0330	2533-4980005 MOBILIZATION	LUMP SUM				3,400.00		

\$321,710.49 Total Bid:

Letting of 02/19/2019

IADOT Apparent Bids

Apparent Bids for Proposal 42-C042-094

RCB CULVERT REPLACEMENT - SINGLE BOX

Letting ID: 19/02/19

Cut-Off Time: 10:00:59 AM

MIDWEST CONTRACTING, LLC 0.00% \$329,909.40 PETERSON CONTRACTORS INC. 0.00% \$341,226.10 BOOMERANG CORP. 0.00% \$376,737.50 PROGRESSIVE STRUCTURES, LLC 0.00% \$405,751.60 LODGE CONSTRUCTION INC. 0.00% \$414,370.20 REILLY CONSTRUCTION CO., INC. 0.00% \$422,566.50	В	idder Name	DBE	Bid Amount
PETERSON CONTRACTORS INC. 0.00% \$341, 226.10 BOOMERANG CORP. 0.00% \$376, 737.50 PROGRESSIVE STRUCTURES, LLC 0.00% \$405, 751.60 LODGE CONSTRUCTION INC. 0.00% \$414, 370.20 REILLY CONSTRUCTION CO., INC. 0.00% \$422, 566.50 IOWA BRIDGE & CULVERT, L.C. 0.00% \$431, 136.25	W.	EIDEMANN INC.	0.00%	\$321,710.49
BOOMERANG CORP. 0.00% \$376,737.50 PROGRESSIVE STRUCTURES, LLC 0.00% \$405,751.60 LODGE CONSTRUCTION INC. 0.00% \$414,370.20 REILLY CONSTRUCTION CO., INC. 0.00% \$422,566.50 IOWA BRIDGE & CULVERT, L.C. 0.00% \$431,136.25	M	IDWEST CONTRACTING, LLC	0.00%	\$329,909.40
PROGRESSIVE STRUCTURES, LLC 0.00% \$405, 751.60 LODGE CONSTRUCTION INC. 0.00% \$414, 370.20 REILLY CONSTRUCTION CO., INC. 0.00% \$422, 566.50 IOWA BRIDGE & CULVERT, L.C. 0.00% \$431, 136.25	PE	TERSON CONTRACTORS INC.	0.00%	\$341,226.10
LODGE CONSTRUCTION INC. 0.00% \$414,370.20 REILLY CONSTRUCTION CO., INC. 0.00% \$422,566.50 IOWA BRIDGE & CULVERT, L.C. 0.00% \$431,136.25	ВС	OOMERANG CORP.	0.00%	\$376,737.50
REILLY CONSTRUCTION CO., INC. 0.00% \$422,566.50 IOWA BRIDGE & CULVERT, L.C. 0.00% \$431,136.25	PR	OGRESSIVE STRUCTURES, LLC	0.00%	\$405,751.60
IOWA BRIDGE & CULVERT, L.C. 0.00% \$431, 136.25	LC	DDGE CONSTRUCTION INC.	0.00%	\$414,370.20
	RE	EILLY CONSTRUCTION CO., INC.	0.00%	\$422,566.50
(8 Apparent Bids)	Ю	WA BRIDGE & CULVERT, L.C.	0.00%	\$431,136.25
	8)	Apparent Bids)		

IADOT Page 1 of 1





HARDIN COUNTY Employee Change of Status Report

Please enter the following	g change(s) as of _	3/9/2016 Date	_	
Name: Angela Silvey				econdary Roads
Address:			Position: Office	Manager
			Salary/Hourly Ra	ate: \$38,220.00 / \$19.60/hr.
City	State	Zıp Code		· ·
Fund 0020 - Seconda	ry Road Fund		_	
Status X Full-time	Permanen	it Part-time	☐ Temporary/Seasonal	Part-time
Reason of Change:				
☐ Hired ☐ Promotion ☐ Demotion ☐ Pay Increase	Resignation Retirement Layoff Discharge			
Leave of Absence				
Other: Hourly adjustm	Dates ent for being rec	lassified as a	37.5 hour employee.	
Dates of Employment:	6/6/2016 to _		Last Day of Wor	rk
			was (or will be paid):	to
begond the last day of the	,		was (or will be paid).	From To
Authorized by:				
	Elected Official or	Department Head		Date
Authorized by			<u> </u>	
	Board of Su	pervisors		Date

HTTP://www.HARDINCOUNTYIA.GOV





HARDIN COUNTY Employee Change of Status Report

Please enter the following cha	ange(s) as of	3/9/2016 Date	_		
Name: Taylor Roll			Department:	Engineer's Office	/Secondary Roads
Address:			Position: Er	ngineer_	
			Salary/Hourl	y Rate: \$93,00)0
City	itate	Zip Code			
Fund 20000 - Secondary	Road Fund		_		
Status Full-time	Permanent	Part-time	☐ Temporary/Seas	onal Part-time	
Reason of Change:					
Hired	Resignation				
Promotion	Retirement				
Demotion	Layoff				
Pay Increase	Discharge				
Leave of Absence			_		
Other: Hourly adjustment	Dates	ssified as a	37.5 hour employe	0	
Other: Trodity adjustment	ior being recta	sameu as a	37.3 flour employe	с.	
	-		_		
4414	0/00/7				
Dates of Employment: 11/1	3/2017_to	То	Last Day of (if applicab.	Work	
Beyond the last day of work, t					
beyond the last day of work, i	ne ronowing va	cation time v	vas (or will be paid)	From	To
Authorized by:					
	Elected Official or De	epartment Head			Date
Authorized by:					
,	Board of Supe	ervisors			Date

County Auditor's Report of Fees Collected

State of IOWA	,	SS:	Carrets (
County of)	Hardin C	ounty				
To the Board of Super	visors of HAR	DIN CO	UNTY:				
I, Jessica Lara, Auditor of the above named County and State, do hereby certify that the following is a true and correct statement of the fees collected by me in my office for the period of 2/1/2019 through 2/28/2019 and the same has been paid to the County Treasurer:							
	N.s.	D		Fees			
4150 Passport fe		. Doc. 14		collected \$490.00			
4150 Photo fees		23		\$345.00			
1100 1 11010 1000			Γotal	\$835.00			
All of which is respectf	ully submitted	l.					
Jessica Lara Hardin County Auditor				Date			
Chairperson, Board of	Supervisors			Date			

HALLIM CO. SHIER INTO

David L. McDaniel 116 14th Avenue lidora, Iown 50627 41-939-8189 -800-568-4373 ax 641-939-8249



A New Co by of Service

18-19 Fiscal Year	February fees			
0001-1-05-1000-440003	Civil Fees	\$	2,418.50	
0001-1-05-1000-440004	Civil Mileage	\$	904.17	
0001-1-05-9000-440001	Mental Transports	\$	-	
		\$	3,322.67	
18-19 Fiscal Year	February fees			
0001-1-05-1000-250100	Contract Law	\$	16,028.61	
0001-1-05-1000-250200	Care Prisoners	\$.	301,834.29	
0001-1-05-9000-440002	Driving Records			
0001-1-05-1000-440006	Purchase Permits	\$		
0001-1-05-1000-441000	Weapon Permits	\$	480.00	
0001-1-05-1000-443000	Work Release	\$	-	
0001-1-05-1000-445000	Sex Offender Reg.	\$	75.00	
0001-1-05-1000-550001	Copy Reports	\$	75.00	
0001-1-05-1000-850100	CO ENF Surcharge	\$	342.50	
0001-1-05-1000-550005	Fingerprint fees	\$	30.00	
0001-4-05-1000-259465	Social Security Reward	\$		
	Total:	\$ 3	\$ 318,865.40	
	Total fees	\$ 322,188.07		
Funds paid to Treasurer on 2/28/2019	FY 19			

APPROVED BY HARDIN COUNTY BOARD OF SUPERVISORS

Chairman		
Date		

RESOLUTION NO. 2019-

A RESOLUTION DECLARING EMERGENCY MEDICAL SERVICES (EMS) AN ESSENTIAL SERVICE IN HARDIN COUNTY, IOWA AND APPOINTING A HARDIN COUNTY EMS SYSTEM ADVISORY COUNCIL

WHEREAS, the Hardin County Board of Supervisors has the authority under Iowa Code 331.301(1) to

"...exercise any power and perform any function it deems appropriate to protect and preserve the rights, privileges, and property of the county or of its residents, and to preserve and improve the peace, safety, health, welfare, comfort, and convenience of its residents"; and

WHEREAS, the Hardin County Board of Supervisors recognizes the, "near crisis status" of the current Emergency Medical Services (EMS) System in Hardin County and the need for the appointment of a Hardin County EMS System Advisory Council to provide for the guidance, research and direction of EMS in Hardin County for the Board of Supervisors.

NOW, THEREFORE, BE IT RESOLVED by the Hardin County Board of Supervisors, that:

- 1. Emergency Medical Services (EMS) is an essential service in Hardin County, Iowa and that the Hardin County Board of Supervisors will exercise the necessary power and functions appropriate to preserve the health, safety and welfare of Hardin County residents and provide for an effective and efficient Hardin County Emergency Medical Services (EMS) System that allows for quality care for the persons living, working or traveling in Hardin County; and
- 2. There is hereby appointed a Hardin County EMS System Advisory Council whose purpose is to provide guidance, research and direction of a county wide EMS System for the Board of Supervisors. The members of the Hardin County EMS Advisory Council shall include: A member of the Hardin County Board of Supervisors; member of the Hardin County Board of Health; the Hardin County Sheriff; the Hardin County Emergency Management Coordinator; the Mayor or elected official designee of each city in Hardin County; the Service Director of each transporting ambulance service and first responder group based in Hardin County; a representative of Greenbelt Home Care; a township representative from each township in Hardin County. Each member of this committee will have an equal vote and only one vote involved in the decision-making process of this advisory committee. Meetings will be held at the Hardin County

Courthouse and will be presided over by the Hardin County Emergency Management Coordinat utilizing Robert's Rules of Order.	tor
Passed and approved this day of March, 2019.	
Reneé McClellan, Chair Board of Supervisors	
Attest:	
Jessica Lara Hardin County Auditor	

HARDIN COUNTY'S POLICY

FOR PUBLIC COMMENT

- The "Public Comments" section of the agenda is your opportunity to address items not on the agenda. A speaker may speak to one (1) issue per meeting for a maximum of three (3) minutes. Official action cannot be taken by the Board at that time, but may be placed on a future agenda or referred to the appropriate department. Keep items germane and refrain from personal or slanderous remarks.
- 2. The public may address any item on the agenda after recognition by the Chair. State your name, address, and group affiliation (if appropriate). You may speak one (1) time for a maximum of three (3) minutes.

Adopted this 1st day of July, 2009.

HARDIN COUNTY BOARD OF SUPERVISORS

Vim Johnson, Chair

Erv Miller, Member

Ens Miller

Ed Bear, Member